

NOTIFICATION TO ATTEND MEETING OF THE NORTH WEST AREA COMMITTEE TO BE HELD IN THE CONFERENCE ROOM - BALLYMUN CIVIC OFFICES ON TUESDAY 19 SEPTEMBER 2017 AT 2.30 PM

AGENDA

	TUESDAY 19 SEPTEMBER 2017	PAGE
1	Minutes of the North West Area Committee Meeting held on Tuesday 18th July, 2017	5 - 10
2	Questions to the Area Manager	11 - 2
3	Cabra Area Office Report, Fergus Synnott, Administrative Officer	21 - 2
4	Cabra-Finglas Housing Report, Derek Healy, Housing Manager	25 - 3
5	Finglas Area Office Report, Aidan Maher, Assistant Area Manager	31 - 3
6	Report on Part VIII for the proposed rebuilding of a house at 8 Avila Park, Cappagh Road, Finglas, Dublin 11. John Flynn Senior Executive Architect	37 - 3
7	Site Framework Study on Kildonan Lands, Pauline Byrne, Partner, Brady Shipman Martin (present to answer questions)	
8	Motion in the name of Councillor Anthony Connaghan	
	That the area committee agrees to amend the City Development Plan to change the zoning on the Scribblestown Green area to ensure the entire green area outside the current railed off area is zoned recreational Z9. At present it is only partly zoned Z9 but also partially Z1	
9	Motion in the name of Councillor Norma Sammon	
	That the Manager writes to the Minister for Climate Change requesting special funding for temporary CCTV as part of a campaign against illegal dumping in the Finglas area.	
10	Recycle IT Presentation, John McEntee, Marketing Manager/Development Manager, Recycle IT	

11	Verbal update of Planning Enforcement in the North West Area, John Downey, Administrative Officer, Land Registry	
12	Public Domain Report, Patrick Smith, A/Public Domain Officer	39 - 46
13	Sports & Wellbeing Partnership Report	47 - 50
14	Traffic Service Requests, Status Report	51 - 76
15	Minutes of the Traffic Advisory Group (TAG) Meeting	77 - 88
16	Motion in the name of Councillor Anthony Connaghan (deferred from the July meeting of the NWAC)	
	That the Manager outlines proposals to deal with the roads/footpaths infrastructure in the North West Area. Currently there are many areas where the footpaths are lifting and where the roads are broken or potholes are present. Having one of the most elderly populations in Western Europe (HSE claim) we need to ensure our roads/footpaths are in a good condition to prevent falls/accidents.	
17	Motion in the name of Councillor Andrew Keegan	
	In the light of recent reports of homeless people and their families having their property being removed, in fact stolen from them, from public streets and parks, it is incumbent on DCC management to protest and protect the human rights of our fellow citizens, who are unfortunate enough to be caught up in the homeless crises.	
18	Ballymun Area Office Report, Mary Taylor, Assistant Area Manager	89 - 98
19	Proposed disposal and acquisition of lands at Balbutcher Lane, Ballymun, Dublin 11	99 - 10
20	Proposed grant of lease of Workshop 1, Poppintree Neighbourhood Centre, Ballymun, Dublin 11	105 - 108
21	Motion in the name of Councillor Andrew Montague	
	That the Council ensures that there are enough barriers at the bottom of Walsh Road to prevent cars getting through and in particular to stop cars mounting the footpaths.	
22	Motion in the name of Councillor Noeleen Reilly	
	That the Council commences an intense clean-up of the Silloge Gardens area following on from the recent insulation works which has left behind some debris, the discovery of needles in the area and the poison of family pets. That the Council finishes off the remaining footpaths and reviews the green areas.	

NORTH WEST AREA COMMITTEE MEETING

MINUTES

TUESDAY 18th July 2017

NWA/152/2017 Minutes of the North West Area Committee Meeting held on Tuesday

20th June 2017.

ORDER: Noted.

NWA/153/2017 Questions to the Area Manager.

ORDER: Noted.

NWA/154/2017 Cabra Area Office Report, Fergus Synnott, Administrative

Officer.

ORDER: Noted.

NWA/155/2017 Recommendation for the addition of Cherrymount House,

Cherrymount Park, Phibsborough, Dublin 7 to the Record of Protected Structures in accordance with Section 54 and 55 of the Planning and Development Act, 2000, Paraic Fallon, Senior

Planner

ORDER: Recommended to the City Council.

NWA/156/2017 <u>Motion in the name of Councillor David Costello</u>

That this Committee calls on Dublin City Council to create a passive policing and security plan for the area to the rear of Ashington Mews

beside the new Rathoath Road flyover.

ORDER: Noted.

NWA/157/2017 Housing Cabra/Finglas Report, Derek Healy, Housing Manager.

ORDER: Noted. Prospect Hill to be a standing item on the

Agenda.

NWA/158/2017 Finglas Area Office Report, Aidan Maher, Assistant Area

Manager

ORDER: Noted.

NWA/159/2017 <u>Motion in the name of Councillor Cieran Perry</u>

This Committee requests that a report is presented to the monthly Area Committee meeting outlining progress made in attempting to relocate the Abigail Centre from its current unsuitable location in a

residential area.

ORDER: The Abigail Centre to be a standing item on the North West Area Committee Agendae.

NWA/160/2017 Public Domain Report, John Twamley, Public Domain Officer

ORDER: Noted. The members welcomed Patrick Smith as the Acting Public Domain Officer.

NWA/161/2017 Report on the Bin Survey/Rollout – Simon Brock, Administrative

Officer, Waste Management.

ORDER: Noted.

NWA/162/2017 Sports & Wellbeing Partnership Report

ORDER: Noted.

NWA/163/2017 Housing Allocations Report July 2017

ORDER: Noted.

NWA/164/2017 Traffic Service Requests, Status Report

ORDER: Noted.

NWA/165/2017 <u>Emergency Motion in the name of Councillor Norma Sammon</u>

Calling on the Council to set out and provide a detailed plan for the assessment of the 6 month trial for the road closure at the bottom of Walsh Road. To provide the following information before works begin:

- Commencement and cessation date for the trial;
- Details of who will assess the road closure;
- Criteria used to assess the road closure:
- An assessment of the impact on the local community and how this will be carried out;
- An assessment of the impact on the wider community (Home Farm Rd, Mobhi Rd, Drumcondra Rd, Grace Park Road etc) and how this will be carried out;
- An assessment of the impact on the local schools, including feedback from staff and parents;
- To provide contact details to all residents in the locality to provide their comments and views;
- To confirm whether a vote by residents will take place and who will be eligible to vote;
- To give consideration to the use of movable barriers that can be raised and lowered according to peak traffic;
- To confirm that any structures put in now are movable if the trial is deemed unsuccessful.

Reason for Emergency Motion:

Walsh Road procurement is now complete and works are expected to be completed before schools resume in September. This is the final opportunity for NWAC to discuss this issue before the works are complete.

ORDER: A monthly update report on the Wider Area Traffic Cell Analysis of Walsh Road, Ferguson Road, Millmount Avenue, Drumcondra to be included in the Traffic Report.

NWA/166/2017

Minutes of the Traffic Advisory Group (TAG) Meeting

ORDER: Noted.

NWA/167/2017

Election of the Chair

ORDER: Councillor Noeleen Reilly was proposed by Councillor, Teresa Keegan and seconded by Councillor Paul McAuliffe and was duly elected.

NWA/168/2017

New Chair to confirm Agenda order for future NWAC meetings, as per March Minutes.

ORDER: Noted. The current Agenda order of meeting will remain.

NWA/169/2017

Verbal Update on the Consultative Forum for the Oscar Traynor Lands, Connell McGlynn, Project Liaison Officer.

ORDER: Noted.

NWA/170/2017

Motion in the name of Councillor Anthony Connaghan

That the Manager outlines proposals to deal with the roads/footpaths infrastructure in the North West Area. Currently there are many areas where the footpaths are lifting and where the roads are broken or potholes are present. Having one of the most elderly populations in Western Europe (HSE claim) we need to ensure our roads/footpaths are in a good condition to prevent falls/accidents.

ORDER: Motion deferred to the September North West Area Committee Meeting.

NWA/171/2017

Motion in the name of Councillor David Costello

That grass cutting and cutting of grass edges happens at the same time in a coordinated manner in the North West Area. As in many areas edges are left over grown.

ORDER: Report to Councillor.

NWA/172/2017

Ballymun Area Office Report, Mary Taylor, Assistant Area Manager

ORDER: Noted.

NWA/173/2017 <u>Emergency Motion in the name of Councillors Andrew Montague,</u> Paul McAuliffe, Noeleen Reilly and Norma Sammon.

That Dublin City Council will establish a consultative forum with residents regarding any development of the Whitehall Car Park and the adjoining site known as the 'nun's field'

ORDER: Agreed.

NWA/174/2017

Presentation on North City Operations Depot, Ballymun by Design Team Lead, Dermot O'Hagan, JNP Architects.

ORDER: Noted.

NWA/175/2017

The proposed assignment of the Council's leasehold interest in Unit 1 Coultry Neighbourhood Centre, Ballymun, Dublin 9.

ORDER: Recommended to the City Council.

NWA/176/2017 Motion in the name of Cieran Perry

This committee supports the retention of the current route of the number 11 bus. Residents are campaigning for the retention of this important public transport service for the local community. The No.11 serves our three main Dublin universities and many primary and secondary schools on one continuous route and facilitates access to these institutions for residents from both sides of city.

ORDER: Report to Councillor

NWA/177/2017

Motion in the name of Councillor Noeleen Reilly

That the area committee supports the naming of the co-op houses in Poppintree after Rose McNamara or Róis Nic Chon Mara who was a member of Inghiní na h-Eireann from 1906-1921 and Vice Commandant of Cumann na mBan in 1916.

ORDER: Report to Councillor

NWA/178/2017

Motion in the name of Councillor Noeleen Reilly

That the Area Committee expresses concern that Ballymun and Whitehall are excluded from the Dublin Airport Community Fund. This is contrary to what was advised to Councillors after a recent presentation at the North West Area Committee.

ORDER: Report to Councillor

NWA/179/2017

Motion in the name of Councillor Noeleen Reilly

The promised works for St Margaret's Halting site are badly needed but it will lead to an overcrowding situation meaning many families will have to enter the homeless system. This area committee now needs to identify land for Traveller Appropriate Accommodation. ORDER: Report to Councillor

NWA/180/2017 <u>Motion in the name of Councillor Andrew Montague</u>

That the council work with Waterways Ireland to prepare a continuous walk-way along the river Tolka between Drumcondra bridge and the Botanic Gardens, and investigate continuing the walkway eastwards through the Botanic Gardens and Glasnevin cemetery to connect with Tolka Valley Park, and investigate connecting eastwards through

Tolka Park.

ORDER: Report to Councillor

NWA/181/2017 <u>Motion in the name of Councillor Andrew Montague</u>

That the Council commence work on the Drumcondra LEIP.

ORDER: Report to Councillor

NWA/182/2017 <u>Motion in the name of Councillor Andrew Montague</u>

That the Council works with DCU, the Glasdrum Arts and Cultural Committee, and local residents associations to set up a Drumcondra

Festival.

ORDER: Report to Councillor

NWA/183/2017 <u>Motion in the name of Councillor Andrew Montague</u>

That the Council works with local volunteers to re-open the pool club

that was so successful in Ballymun for years.

ORDER: Report to Councillor

NWA/184/2017 A.O.B.

NWA Councillors:

ORDER: Councillors Noeleen Reilly, Seamus McGrattan, Emma Murphy,

Norma Sammon, Paul McAuliffe, Cathleen Carney Boud, David Costello, Cieran Perry, Andrew Keegan, Teresa Keegan, and

Andrew Montague.

Apologies: Councillors Brendan Carr, Anthony Connaghan, and Aine

Clancy.

Consultants: Dermot O'Hagan, JNP Architects.

Officials: Aidan Maher (Senior Executive Officer), Mary Taylor (Senior

Executive Officer), Derek Healy (Area Housing Manager – Finglas/Cabra), Declan Ronan (Area Housing Manager – Ballymun), Fergus Synnott, (Administrative Officer – Cabra), Bridget Gilbert (Senior Staff Officer), Lorna Hickey (Assistant Staff Officer), Patrick Smith (A/Public Domain Officer), Sean Callaghan (Graduate Engineer), Eileen Quinlivan (Executive

Manager), Ruth Dowling, (Project Manager), Eithne Gibbons, (Senior Executive Officer - Waste Management Division), Simon Brock (Administrative Officer - Waste Management) and Paraic Fallon (Senior Planner).

Councillor Noeleen Reilly
Chairperson

The meeting concluded at 4.50

Q. 1 Councillor Séamas McGrattan

To ask the Manager to replace the bins in (details supplied) as the residents are unable to open the current bins.

Q. 2 Councillor Séamas McGrattan

To ask the Manager to look at putting traffic calming measures at (details supplied).

Q. 3 Councillor Séamas McGrattan

To ask the Manager to paint the gates in (details supplied).

Q. 4 Councillor Séamas McGrattan

To ask the Manager to cut back the overgrown hedging at trees at the entrance to (details supplied).

Q. 5 Councillor Séamas McGrattan

To ask the Manager to repair the footpath outside (details supplied).

Q. 6 Councillor Séamas McGrattan

To ask the Manager to replace the damaged tarmac around the (details supplied)

Q. 7 Councillor Séamas McGrattan

To ask the Manager to cut the trees behind (details supplied).

Q. 8 Councillor Séamas McGrattan

To ask the Manager to clear all the gullies in (details supplied).

Q. 9 Councillor Séamas McGrattan

To ask the Manager to place new traffic barriers on the footpaths at the new entrances to (details supplied).

Q. 10 Councillor Séamas McGrattan

To ask the Manager to have the weeds sprayed in (details supplied).

Q. 11 Councillor Séamas McGrattan

To ask the Manager to repair the damaged road surface on (details supplied).

Q. 12 Councillor Cathleen Carney Boud

To ask the Manager a) what insulation works have been completed at (details supplied)? B) when will the attic insulation be installed? C) Will vent tiles be installed and when?

Q. 13 Councillor Cathleen Carney Boud

To ask the Manager (details supplied) where a tenant was recently housed and the snag list was not completed.

- A) The window that is boarded up needs replacing, could a timeframe for these works be provided?
- B) All of the windows need looked at and possibly repaired as they dont open/close properly. There is also a problem where the vents in the windows are so wide they let

in flies is there a fly net or part of the vent missing and could that be checked? Can the manager confirm if these windows are on the list to be replaced?

C) The day a council worker or a contractor was at the house with the snag list (approx on the 10th June) the tenant gave him a key so that he could access the property later in the day. The key was never returned. Could the manager investigate and have the key returned? If not could the locks be changed?

Q. 14 Councillor Cathleen Carney Boud

To ask the Manager for an update on the maintenance issues at (details supplied) (see Q51 to NWA July 2017)

- A) to look again at the positioning of the kitchen units and reconsider new units. The cooker is in a corner where drawers can't open fully as they hit off the handles of the cooker. Likewise the cooker door cannot open fully because of the drawer which is actually dangerous when cooking because the door swings back when it hits the drawers and could cause a scalding accident.
- B) to confirm if an inspection of the draughty coming from the patio door and windows took place and whether drought excluders are being installed
- C) to reconsider the decision not to relocate the boiler from the bedroom as the Doctor is concerned that the tenants lung condition could be exacerbated by the boiler being in the room if it is on while he is in there.
- D) to confirm if the new rules brought in by the Minister, for landlords to supply carbon monoxide alarms, applies to council properties? Also could the manager confirm one will be provided to the tenant? In July the response stated that the dwelling would be inspected to consider if the alarm was to be provided and also to consider the provision of a fire blanket. Could the manager provide an update on that?

Q. 15 Councillor Cathleen Carney Boud

To ask the Manager to arrange for a proper cleansing of the area at (details supplied)

Q. 16 Councillor Cathleen Carney Boud

To ask the Manager to arrange for the damaged fireplace to be repaired at (details supplied).

Q. 17 Councillor Cathleen Carney Boud

To ask the Manager to consider providing parking bays in (details supplied) as the road is very narrow and cars parking along there makes it quite dangerous.

Q. 18 Councillor Cathleen Carney Boud

To ask the Manager to arrange for the front door locks to upgraded at (details supplied). Other units have been supplied with double locks which are much stronger and safer.

Q. 19 Councillor Cathleen Carney Boud

To ask the Manager to supply a breakdown of how many dog fouling bins are available in each of the following parks? (details supplied)

Q. 20 Councillor Cathleen Carney Boud

To ask the Manager to confirm why a housing applicant would lose their place on the list when adding someone else to their application? Could the manager comment specifically on the application of (details supplied). Could those years lost be recovered?

Q. 21 Councillor Cathleen Carney Boud

To ask the Manager to confirm why there has now been a further delay in the proposed instalment of a new door at (details supplied)? These works were supposed to take place last year, were delayed until March, were then delayed again with a commitment given for the end of May, and the works have still not been completed.

Q. 22 Councillor Cathleen Carney Boud

To ask the Manager to confirm if the gaps in the fencing which was installed around (details supplied) will be completed and why they have been left like that?

Q. 23 Councillor Emma Murphy

To ask the Manager for DCC to liaise with LUAS regarding the work being done outside working hours at (details supplied). I have raised this before & have recently had residents in touch with me again this weekend regarding being woken up at 4am on Saturday morning & before 8am on Sunday by works on the site. This type of disturbance is totally unacceptable & now with children returning to school it is even more so.

Q. 24 Councillor Emma Murphy

To ask the Manager to have speed ramps put in place in (details supplied). There is a serious problem with speeding in the estate & parents are very concerned with the safety of their children.

Q. 25 Councillor Emma Murphy

To ask the Manager for parking enforcement to carry out another investigation of the parking at the corners of (details supplied). The last action carried out was successful but dangerous parking has returned to the corners blocking view of oncoming traffic and paths.

Q. 26 Councillor Emma Murphy

To ask the Manager to have the pothole on (details supplied) repaired.

Q. 27 Councillor Emma Murphy

To ask the Manager if there are any further plans for the development of housing on the (details supplied).

Q. 28 Councillor Emma Murphy

To ask the Manager when the upgrading of the railings at (details supplied) is due to take place.

Q. 29 Councillor Emma Murphy

To ask the Manager if there will be more bins introduced into the (details supplied) and if so where.

Q. 30 Councillor Emma Murphy

To ask the Manager to have the bollards at (details supplied) at the green repainted.

Q. 31 Councillor Emma Murphy

To ask the Manager f there is a plan to increase the public lighting in (details supplied) to increase safety and use. The paths are used by commuters and school children, which will also see an increase when the LUAS is open.

Q. 32 Councillor Emma Murphy

To ask the Manager is there a timeline on the housing to be built on (details supplied).

Q. 33 Councillor Noeleen Reilly

To ask the Manager to prune the trees and bushes at the (details supplied). Can you to give a time when these will be done?

Q. 34 Councillor Noeleen Reilly

To ask the Manager for an update on the (details supplied).

Q. 35 Councillor Noeleen Reilly

To ask the Manager to ensure that the next playground equipment in (details supplied) caters for Children with disabilities.

Q. 36 Councillor Noeleen Reilly

To ask the Manager to supply kissing gates on (details supplied) to stop the scramblers and quads. There is consistent drug dealing taking place here and these vehicles are being used to supply the drugs.

Q. 37 Councillor Noeleen Reilly

To ask the Manager to erect children at play sings at the entrance of (details supplied).

Q. 38 Councillor Noeleen Reilly

To ask the Manager to trim the hedges at (details supplied) as they are growing out into car spaces.

Q. 39 Councillor Noeleen Reilly

To ask the Manager when will the dishing be done on (details supplied) as there are wheelchair users who cannot get access to the footpaths?

Q. 40 Councillor Noeleen Reilly

To ask the Manager for an update on the remedial works on Pyrite in (details supplied).

Q. 41 Councillor Noeleen Reilly

To ask the Manager to give an update where and when the slabbing is being repaired in (details supplied).

Q. 42 Councillor Noeleen Reilly

To ask the Manager at (details supplied) junction to change the full green light going straight ahead to a straight ahead arrow so traffic turning right have to wait for the green arrow to turn right, like it is at Ballymun Road and Northwood junction as there has been a few accidents here.

Q. 43 Councillor Anthony Connaghan

To ask the Manager the number of times has mobile covert CCTV has been used in the Northwest Area and how successful it was? Can we look at using this more often for areas with persistent dumping?

Q. 44 Councillor Anthony Connaghan

To ask the Manager to arrange for speed ramps to be placed on Casement Park as there has been many incidents of cars and bikes speeding down the road. It is being used as a rat run off the main Kildonan Road and there are many young kids on the road.

Q. 45 Councillor Anthony Connaghan

To ask the Manager to arrange for the replacement of the door at (details supplied). This door was damaged by An Garda Siochána a number of years ago (mistaken address) and was supposed to be fixed by them but this never happened. Did DCC ever engage with AGS to arrange for the door to be replaced?

Q. 46 Councillor Anthony Connaghan

To ask the Manager if the LED upgrade to traffic lights (Dublin City Traffic Signal Conversion Project) has reached Finglas yet and if not, why not?

Q. 47 Councillor Anthony Connaghan

To ask the Manager to arrange for an inspection of the traffic lights at the junction of the North Road/Finglas village. A local residents reported a faulty light and one light which was turned away from where it should be pointing.

Q. 48 Councillor Anthony Connaghan

To ask the Manager to arrange for speed ramps or other traffic calming measures to be placed on Plunkett Green as many residents have reported incidents of speeding and reckless driving along this stretch of road.

Q. 49 Councillor Anthony Connaghan

To ask the Manager to arrange for the footpaths around (details supplied) to be inspected and re-instated as they are in a poor state.

Q. 50 Councillor Anthony Connaghan

To ask the Manager to arrange for the green area at Wellmount Drive/Wellmount Road to be railed off similar to the work carried out previously at Farnham Drive.

Q. 51 Councillor Anthony Connaghan

To ask the Manager to arrange for an inspection of the footpaths along Dunsink Park to be inspected as they are in a poor condition. The area around the lane at Dunsink Green is particularly bad and is sunken in many places. Can the Manager arrange for their re-instatement?

Q. 52 Councillor David Costello

To ask the Manager to provide a break down of the range of rents being paid by the Council for homeless HAP tenants.

Q. 53 Councillor David Costello

To ask the Manager to provide details in relation to the number of families approved for Homeless HAP still living in emergency accommodation.

Q. 54 Councillor David Costello

To ask the Manager to provide a report on St. Helena's Drive rapid build.

Q. 55 Councillor David Costello

To ask the Manager to provide a commitment to the principle of social mix on any further developments in Finglas South. (Including the Valley site)

Q. 56 Councillor David Costello

To ask the Manager that given the work being carried out by the new owners of the Barry Shops can the Manager provide details of his commitment to improve public domain in the area?

Q. 57 Councillor David Costello

To ask the Manager to provide an update in relation to the urgent need for traffic calming on the river road at the bend adjacent to Pelletstown gatehouse.

Q. 58 Councillor David Costello

To ask the Manager to question the Contractors responsible for maintaining edges of grass verges. See attached at the bottom of Wellmount Road. The green at entrance to Magenta Crescent is bad too. This is repeated all over the North West Area.

Q. 59 Councillor Andrew Montague

To ask the Manager will the Council set out the reasons why they are planning to install a new road into Hampton Wood?

Q. 60 Councillor Andrew Montague

To ask the Manager that the Council installs 'no cycling on the footpath' signs on Griffith Avenue Extension footpath at the junction with Ballygall Road East. There is a bike lane on the footpath on Griffith Avenue as far as this junction and many bikes continue along the footpath where there is no bike lane, but the footpath is too narrow, and the road is quiet, so cyclists should be on the road, and they need a reminder to stay off the footpath. Photos attached.

Q. 61 Councillor Andrew Montague

To ask the Manager will the Council replace the rotting wood in the park in Whiteacre. The holes in the wood are major trip hazards.

Q. 62 Councillor Paul McAuliffe

To ask the Manager for a bike stand at the shop (details supplied).

Q. 63 Councillor Paul McAuliffe

To ask the Manager provide me with a report detailing the method in place for policing casual trading in the (details supplied). Can he state how many traders have been granted permission, how this system is monitored, the contact details of the monitoring agents and how they liase with shop owner who trade on the private landings during this period.

Q. 64 Councillor Paul McAuliffe

To ask the Manager the footpath outside no (details supplied) has been temporary fixed and needs to be reinstated after works carried out by Bord Gais 10 years ago.

Q. 65 Councillor Paul McAuliffe

To ask the Manager to review the report (details supplied) and make recommendations for repairs

Q. 66 Councillor Paul McAuliffe

To ask the Manager, there are large Rat holes in the grass verge outside (details supplied). Irish Water have said it's nothing to do with them, told us to contact someone else Dublin city council. You can fit your foot into the holes and could easily break an ankle. It is a claim waiting to happen. Can we arrange for the holes in the verge to be filled in at the very least?

Q. 67 Councillor Paul McAuliffe

To ask the Manager can the City Council identify the location of the original register of graves between 1929 and 2015 of (details supplied).

Q. 68 Councillor Paul McAuliffe

To ask the Manager can the Manager install extra speed bumps in (details supplied). While there currently is a speed bump at the top and bottom of the road, this does not deter the numerous cars from speeding up the road. As there are numerous young kids on the road I would appreciate your help in finding a solution.

Q. 69 Councillor Paul McAuliffe

To ask the Manager can the Manager explain why The Pitch and Putt course in (details supplied) is being closed form September to March?

Q. 70 Councillor Teresa Keegan

To ask the Manager to provide an update on plans for the provision of senior citizen accommodation in the North West Area in order to reinstate the Financial Contribution Scheme which has proved so successful in the past.

Q. 71 Councillor Teresa Keegan

To ask the Manager the timescale for the commencement and completion of the proposed development of the (details supplied) and the various milestones in between.

Q. 72 Councillor Teresa Keegan

To ask the Manager the timescale for the commencement and completion of the plans for the (details supplied).

Q. 73 Councillor Teresa Keegan

To ask the Manager to report on plans for resurfacing of damaged section of the carriageway on (details supplied).

Q. 74 Councillor Teresa Keegan

To ask the Manager to provide a detailed report on housing provision in the Dublin North West Area, with a breakdown of location and numbers of houses under construction, or proposed, with details of the procurement method in each case for the five year period beginning in 2016.

Q. 75 Councillor Teresa Keegan

To ask the Manager to provide details of the funding allocation to the North West Area for the purpose of purchasing houses each year from 2012 to date, with a breakdown of the number of houses purchased in each year.

Q. 76 Councillor Teresa Keegan

To ask the Manager to provide an update on the functioning and implementation of the Walsh/Ferguson traffic plan, particularly in respect of safety concerns about cars mounting the footpath in order to get around the bollards, the issues which have been reported as a result of the plans implementation, and the specific steps he is taking to address these concerns.

Q. 77 Councillor Teresa Keegan

To ask the Manager to address residents concerns the recent opening of a late night bar(details supplied), and also the use of the (details supplied). Will the Manger clarify the planning status of both of these uses, and will he outline the steps he will

take to address local residents concerns about late night disturbance and traffic issues.

Q. 78 Councillor Teresa Keegan

To ask the Manager to provide a comprehensive response to a query first raised in Question 27 of the March NWA committee meeting, in respect of a dangerous footpath configuration, and in view of the fact that the original response was not an accurate one and that this estate was not intended for taking in charge, can he now clarify what recourse residents have in order that the dangerous public safety issue at this location can be addressed, will he clarify if this configuration is in compliance with the original planning permission, whether Dublin City Council still holds a bond for this development and can he give an undertaking that this dangerous situation will be addressed.

Q. 79 Councillor Teresa Keegan

To ask the Manager to respond to this issue a request from residents in (details supplied) that each would be provided with a key to the laundry room in order that it can be kept closed and secure.

Q. 80 Councillor Teresa Keegan

To ask the Manager to provide an update on the site at (details supplied) which has been earmarked for a PPP housing development, where residents are concerned about this being an inappropriate use of the site and will he say if there is scope for bringing forward and affordable housing scheme or a cooperative housing scheme on this site, either of which would be welcomed by local residents.

Q. 81 Councillor Cieran Perry

To ask the Manager to provide an update on the (details supplied). It appears that the scheme has been suspended again without notification to Councillors.

Q. 82 Councillor Cieran Perry

To ask the Manager to confirm the ownership of the land outside (details supplied).

Q. 83 Councillor Cieran Perry

To ask the Manager to provide an update on the lands which are the subject of discussions between (details supplied).

Q. 84 Councillor Cieran Perry

To ask the Manager why there is a reported delay of over 2 weeks for (details supplied). Can the Manager confirm whether a lack of staff resources is responsible for these delays?

Q. 85 Councillor Cieran Perry

To ask the Manager can the Manager confirm the criteria required for a (details supplied)?

Q. 86 Councillor Andrew Keegan

To ask the Manager relating to NAMA properties for sale in the North West Area, have DCC made an offer or been asked by Nama to make an offer on properties listed below:

11, 21,31 Seagrave Court, 32, 36, 33 Melville Rise, 55 Seagrave Way 68 Seagrave Drive, 69 Seagrave Drive.

All in Meakstown. Also Prospect Hill Finglas.

Q. 87 Councillor Andrew Keegan

To ask the Manager can the overgrown weeds and rubbish be cleared from the pedestrian link walk through on Shanliss Way Santry This is the walk through/Lane way leading to Aldi on Coolock Lane?

Q. 88 Councillor Andrew Keegan

To ask the Manager as a matter of urgency for double yellow lines to be installed on the corner Shanliss Walk / Shanliss Way Junction also on left hand corner of Oldtown Park / also Shanliss Drive on to Shanliss Road.

Q. 89 Councillor Norma Sammon

To ask the Manager if a request has been lodged for a feasibility study for a new bus route between (details supplied) and, if not, if one could be lodged.

Q. 90 Councillor Norma Sammon

To ask the Manager to organise a campaign against illegal dumping in the (details supplied).

Q. 91 Councillor Norma Sammon

To ask the Manager to build a pathway across the top of (details supplied), to connect the two pedestrian gates, without interfering with the football pitches. The walkway is already worn the grass away and would be less unsightly to have it landscaped.

Q. 92 Councillor Norma Sammon

To ask the Manager to erect dog waste signs beside the trees along (details supplied) to deter the current practice of dumping dog waste in the area?

Q. 93 Councillor Norma Sammon

To ask the Manager to confirm how often the Litter Warden visits the shops area on corner of (details supplied). Waste outside (details supplied) is particularly bad.



The Chairman and Members of North West Area Committee.

Meeting: 19th September 2017

Item No: 3

Cabra Area Office Report

Ashington Mews

The Area Office has been liaising with residents regarding complaints of anti-social behaviour coming from the area of the Ratoath Flyover. Irish Rail is engaging a contractor to remove graffiti from the bridge and the grassed area is now being maintained by DCC Parks Division. There has been a long standing issue with a horse being kept in one section and Parks are endeavouring to have it removed by the Control of Horses Section.

Broome Lodge

The opening of Broome Lodge is now scheduled for 4th October. This allows some extra time for completion of works as delays have been caused by staff leaving.

Cabra Road and Park

The Administrative Officer (AO), Cabra Area Office and the Public Domain Officer met with residents' representatives to discuss their ongoing concerns regarding the maintenance of the area from a waste management perspective. An agreement was reached regarding a modus operandi for reporting and responding to issues. Cabra Road has experienced considerable disruption due to LUAS works but these have now largely been completed. It also suffers from a high level of rental properties and subsequent issue with bins. A concerted campaign involving letter drops, monitoring and litter warden visits is being undertaken to address the situation.

Shared Services Proposal for Cabra Office

A draft design brief has been prepared by the City Architect's Division and issued to three architectural firms. Subject to agreement on design and overall costs, it is hoped that construction can begin by early New Year.

Mount Bernard Playground Extension

The children's playground has now opened. The facility is working well and is extremely busy with parents and children enjoying the space. The post installation inspection shows the site is safe and fit for purpose apart from some minor remedial works which have now been completed. The Parks Department continues to monitor the site and have arranged to have a further and final safety inspection in the next week.

As a natural play area, this type of facility focuses on play opportunities provided by nature where children can play 'in and with' natural elements.

Proposed Park Extension into TII lands

DCC Parks Superintendent and the Area Office AO met with Transport Infrastructure Ireland (TII) and both parties agreed to do some due diligence in relation to any potential land transfer. The issues are:

- Clarification that TII do not have any strategic need to retain the lands into the future;
- that there are no potential hazards to the public in DCC taking in charge of the lands and developing it for public use/access;
- that there are no significant costs to be incurred by DCC in taking in charge these lands.

A further meeting will be arranged with TII to progress the matter.

Planters

Over the summer our Community and Public Domain teams have been working with residents to enhance their areas with additional planting and with placing planters in strategic locations.

Road Improvements

A substantial resurfacing of Connaught Street and Dowth Avenue were undertaken over the summer bringing much needed improvements. Ashtown Grove also benefited from upgrading of the road surface.

The Blackhorse Avenue project is scheduled for completion before the end of the year. Work on the Cabra Gate to Springfield Road will be substantially completed by the end of November. Any necessary snagging will be addressed in December.

Shandon Gardens

A contractor has been engaged to undertake repairs to the boundary wall that separates Shandon Gardens from the canal bank.

Community & Social Development

Summer Projects

Riverston Abbey, Annamoe and 'Sharing the Journey', which is for children with hearing difficulties and their siblings, were a great success. Other camps and activities in John Paul Park, Ventry Park and St Finbarr's G.A.A. Club were also enjoyed and well attended.

<u>Festivals</u>

St Finbarr's Festival ran for a week in August with lots of activities for all sections of the Community. It was organised and supported by a large group of enthusiastic volunteers. All activities attracted large numbers of attendees.

Community Fun Days

Residents Groups: C.A.S.S., Glenbeigh, Drumcliffe, Royal Canal Park and Regal Park held family fun days and availed of gazebos, tables, bunting and play equipment made available by the Community Development Team and the Area Office.

Leinster Street hosted an evening to celebrate the life and times of "Bang Bang" the legendary character well known in the City. His real name was Thomas Dudley. He hopped on and off buses with a large key which he used as a gun, under the illusion, that he was a cowboy on a stage coach protecting passengers from Indians. He died in 1981 and was buried in a mass grave in Drumcondra. The Community Group raised the money to erect a plaque in his memory and held the event outside the Bang Bang Café on Leinster Street,

which is named after him. An actor performed a monologue from an original No10 Bus which he frequently used. There was Dublin coddle and traditional music for the people who turned out on the night.

The NWA City Neighbourhood Awards presentation took place on the 7th September in Ballymun, attended by groups from Cabra, Phibsborough, Finglas and Ballymun. The winners go forward to the Citywide Competition. The overall results will be announced at the Awards Ceremony in Croke Park on 21st September.

The garden in Christ the King Day Centre was officially opened on the 24th August. The project was funded by Dublin City Council. There was a large crowd in attendance and music and refreshments were provided for the celebration. There is a large elderly population in Cabra and this new entrance and recreational space is very welcome by the community, clubs and groups who attend there.



Christ the King Day Centre Garden official opening

Aidan Maher Assistant Area Manager



The Chairman and Members of North West Area Committee.

Meeting: 19th September 2017

Item No: 4

Housing Matters: Cabra-Finglas Report 1st Jan - 1st Sept

Estate Management

	FINGLAS	CABRA
No of Anti social complaints per 1997 act Drug Related	49	15
No of Anti social complaints per 1997 act Not Drug Related	53	19
No of other Complaints	163	119
Total Complaints	265	153
No of Anti Social Interviews per 1997 act	45	14
No of Other Interviews	130	98
Total Interviews	175	112
No of Requests for mediation	15	15
No of Complaints referred to central unit for Action	8	1
No of Section 20 Evictions	0	0
No of excluding Orders applied for by Tenant	0	0
No of Excluding orders applied for by DCC	0	0
No of surrender of Tenancies due to Anti Social Behaviour	1	0
No of Notice to Quits sent to Central Unit	1	0
No of Court Orders Granted	1	0
No of Appeals / Judicial Reviews Challenges	0	0

No of Warrants executed (Evictions)	0	0
-------------------------------------	---	---

Housing Allocations

Category	Housing		Transfers	
	FINGLAS	CABRA	FINGLAS	CABRA
Bands 2 & 3	8	3	2	0
Medical	2	1	0	0
Welfare	3	0	2	0
Homeless	18	7	0	0
Travellers	1	0	0	0
De-tenanting	0	0	0	0
Estate Management	0	0	0	0
Maintenance Grounds	0	0	0	0
Surrendering Larger	0	0	0	0
Unable to afford	0	0	0	0
Total	32	11	4	0

Senior Citizens Allocations

Category	Housing		Transfers	
	FINGLAS	CABRA	FINGLAS	CABRA
Bands 2 & 3	3	4	5	0
Medical	2	0	1	0
Welfare	0	0	1	1
Homeless	1	2	0	0

Travellers	0	0	0	0
Estate	0	0	0	1
Management				
De-tenanting	0	0	4	4
Maintenance	0	0	0	0
Grounds				
Surrendering	0	0	2	0
Larger				
Unable to afford	0	0	0	0
Financial	1	0	0	0
Contribution				
Total	7	6	13	6

Voids Report

To the 1st of September there are 21 vacant housing units in the Finglas Area

Address	Type of unit	Date of	Remarks
		vacancy	
80 Cappagh Avenue	House	06/06/2017	Works in progress
14 Cardiffsbridge Avenue	House	07/04/2017	Works in progress / On offer
29 Cardiffsbridge Avenue	House	11/07/2017	Works in progress
84 Cardiffsbridge Road	House	03/01/2017	Works in progress / On offer
52 Casement Drive	House	09/06/2017	Works in progress
19 Casement Green	House	16/03/2017	Works in progress
23 Casement Green	House	16/03/2017	Works in progress
60 Clancy Road	House	17/07/2017	Works in progress
33 Dunsink Drive	House	04/04/2017	Works in progress / On offer
55 Finglaswood Road	Maisonette	30/05/2017	Works in progress
49 Glenties Park	House	30/01/2017	Works in progress
1 Hazelcroft Gardens	House	26/06/2017	Works in progress / On offer
51 McKelvey Ave	House	04/04/2017	Works in progress / On offer
7 Plunkett Crescent	House	25/08/2017	Works in progress
61 Ratoath Avenue	House	27/06/2016	*
63 Ratoath Avenue	House	26/07/2016	*
42 Ratoath Avenue	House	17/07/2016	Works in progress

90 Ratoath Avenue	House	04/07/2016	Works in progress
60 Valeview Drive	House	01/08/2017	Works in progress
25a Valeview Gardens	House	04/07/2017	Works in progress
3 Wellmount Court	House	13/10/2016	Been used for Fire Emergency

*61-63 Ratoath Avenue

A.H.B (Novas) is finalising proposal for the submission to the D.O.E

To the 1st of September there are 12 vacant housing units in the Cabra Area

Address	Type of unit	Date of vacancy	Remarks	
273 Bannow Road	House	30/01/2017	Works in progress / On offer	
17 Blackhorse Grove	House	08/06/2017	Works in progress / On offer	
160 Carnlough Road	House	02/06/2017	Works in progress	
332 Carnlough Road	House	12/04/2017	Works in progress / On offer	
9 Dunard Park	House	18/08/2017	Works in progress	
139 Fassaugh Road	House	24/03/2017	Works in progress / On offer	
41 Glenbeigh Road	House	24/03/2017	Works in progress / On offer	
45 Killala Road	House	06/07/2017	Works in progress / On offer	
50 Park View	House	19/05/2017	Works in progress	
55 Rathbourne Court	Apt	19/05/2017	Works in progress	
297 Saint Attracta Road	House	10/03/2017	Works in progress	
56 St Eithne Road	House	05/5/2017	Works in progress	

To the 1st of September there are 7 vacant senior citizens units in the Finglas area

Address	Type of Unit	Date of vacancy	Remarks
42 Brookville Court	1 bed	05/07/2017	Works in progress/ On offer
35 Clareville Court	Bedsit	19/06/2017	Works in progress
36 Clareville Court	Bedsit	23/06/2017	Works in progress
60 Clareville Court	1 bed	19/06/2017	Works in progress

11 Deanstown Court	1 bed	12/07/2017	Works in progress / On offer
11 Kilshane Court	Bedsit	12/07/2017	Works in progress/ On offer
54 Mellowes Court	Bedsit	13/07/2017	Works in progress

To the 1st of September there are 6 vacant senior citizens units in the Cabra area

Address	Type of Unit	Date of	Remarks
		vacancy	
40a Broombridge Road	Bedsit	07/06/2017	Works in progress
4 Convent View Cres	Bedsit	29/08/2017	Works in progress
13 Convent View Cres	Bedsit	06/07/2017	Works in progress
9 Dunard Court	Bedsit	26/04/2017	Works in progress
4 Dunmanus Court	1 bed	03/07/2017	Works in progress
13 Dunmanus Court	1 bed	18/08/2017	Works in progress

St Finbarr's Court:

The procurement process for the design team will commence in September.

Rents Update

The Finglas Area Office continues to provide a rent assessment service for tenants living in the Finglas and Cabra areas.

Finglas Rent Assessment Update 1 st Jan – 1 st June			
Assessments	547		
Permission To Resides	151		
Refunds	12		

<u>Barry Area</u>

Court proceeding scheduled to take place on the 9th October.

Choice Based Letting

The following dwellings were advertised up until 25th August:

- a) 55 Finglaswood Road (53 Applicants applied)
- b) 1 Hazelcroft Gardens (27 Applicants applied)

Broome Lodge

Nominations are been finalised for Broome Lodge with Cluid. In this complex there will be 35 x1 bed units and 8 x 2 bed units.

Cluid have stated that the units should be ready by early October and they are hoping to start interviewing nominees by mid September.

Woodbank Drive (5 Units)

Tenders have been assessed and standstill period completed. We expect to enter into contract soon.

Rathvilly Park/Virginia Park (12 Units)

Tenders have been assessed and standstill period completed. We expect to enter into contract soon.

Prospect Hill

At the July Meeting Councillors requested that Prospect Hill be a standing item on the NWAC Agendae. I am happy to report that the remediation works at Block 2 are due to be completed by the end of this month.

A review of the files of applicants who were previously offered accommodation in this development is underway.

<u>St Helena's Drive Update</u> The first phase has been completed (28th August)

21 dwellings were allocated in this phase - 14 Homeless and 7 Housing Applicants.

8 dwellings were 3 bedrooms and 13 were 2 Beds

The second phase is due to be completed by the end of September.

It is intended to allocate 15 Homeless and 3 Housing Applicants to these dwellings.



Aidan Maher **Assistant Area Manager**



The Chairman and Members of North West Area Committee.

Meeting: 19th September 2017

Item No: 5

FINGLAS AREA OFFICE REPORT

Update on Kildonan Lands Project

Following public consultation the Lands Framework Study has been completed by Brady Shipman Brady. A summary report has been circulated to members. Pauline Byrne, Partner, BSM will be present at the September meeting of the NWAC to respond to comments from members.



Next Steps

At the July Meeting Councillors requested that a report is presented to the monthly Area Committee meetings outlining progress made in attempting to relocate the Abigail Centre.

The Kildonan site was transferred to Dublin City Council from the OPW for the provision of a day and residential service to meet the needs of vulnerable women with histories of homelessness.

Now that the Site Framework Study has been completed the next step is to establish how the existing service can continue and that the City Council has satisfied the terms of the agreement for the transfer of the lands from the OPW.

The Housing Department has informed our office that they will consider including the lands in the Social Housing Programme when the requirements for the continuation of the service have been determined by the DRHE.

The next Meeting of the group chaired by Rita Burtenshaw, the Independent Facilitator, is scheduled for 4.30 pm on the 21st September.

Brendan Kenny, Assistant Chief Executive, will attend a meeting with the WFTRA Committee and public representatives in the Finglas Area Office at 4 pm on the 27th September.

Liam Mellows Working Group (WG)

The inaugural meeting of the WG was held in the Finglas Area Office on the 6th September. Following the meeting a site inspection was made of the proposed site. The next meeting will be held on the 10th October.

Membership

Cllr Áine Clancy (chair of Group and Chair of Arts and Cultural Advisory Group)

Cllr Micheál Mac Donncha (Ard Mheara)

Cllr Cieran Perry

Gerry Buckley (Liam Mellows Memorial Committee)

Anthony Dunne Liam Mellows Memorial Committee)

Second representative of the Liam Mellows Memorial Committee

Robert Ballagh (Artist)

Ray Yeates (City Arts Officer)

Ruairí Ó Cuív (Public Art Manager)

Aidan Maher (Finglas Area Office)

NWA Parks Staff changes

Two staff in the Parks Department are the contact points for NWA parks queries:

a) Fergus O'Carroll, Senior Executive Parks Superintendent

Ext 3436

b) Brid Brosnan Executive Parks Superintendent

Ext 3144

<u>Finglas Cabra Drug & Alcohol Task Force Coordinator for Finglas Safety Fora</u>

Jackie Phelan resigned on the 1st September to take up a full-time Masters Degree scholarship in DIT. The recruitment process for a successor is underway. It is hoped that a replacement will be appointed next month.

There is no change in dates for fora meetings up to the end of the year. John Bennett will Chair these meetings until the new Co-ordinator commences work.

Community & Social Development

Environmental Workshops:

The Community and Social Development Section worked with Global Action Plan (GAP) on a number of "Greening Neighbourhood Projects" this summer. It is hoped that this collaborative project would benefit groups and give them a better understanding of sustainable and bio diversity planting. The first enhancement project took place in Barry Park in July. An area in the park was planted by residents under the supervision of GAP Ballymun. The second workshop took place in August with the Finglas Tidy Towns Group. The group identified an area at the back of St. Canice's GNS which they wanted to enhance. With the support of Dublin City Council and GAP the Area Enhancement Project was completed in August. It is hoped to build on this successful initiative in 2018.

Finglas Summer Projects:

This year there were six voluntary and one non voluntary summer projects in Finglas. The Finglas Summer projects cater for approximately 700 children. Dublin City Council supported the projects with grant assistance as well as providing summer students to the projects. Dublin City Council would like to acknowledge the great effort made by the committees to the projects.

Positve Wellness Fortnight:

The Finglas Wellness Fortnight is taking place from Sunday 10th September to Friday 22nd September 2017. It was was launched on Sunday 10th September 2017 at the Finglas Sports and Fitness Centre, Mellowes Road.

The Finglas Wellness Fortnight will include various free events and activities to promote positive wellness. There will be healthy eating workshops, baby massage, FYRC feel good factor workshops, a HIV lunch time seminar, lip sync battles, two wellness walks through Tolka Park, two pamper days (one Youth pamper day), SOS training, Jigsaw workshop, Abigail Centre community fete, and a men's health promotion day in the Finglas Men's Shed.

For further details on any of the events and activities, booklets are available or please contact the Community and Social Development Section on (01) 2225400.

The Finglas Wellness Group is an ad-hoc group of diverse organisations and members of the Finglas Community, who work together to deliver services to help encourage positive mental health and also to educate the wider community with suicide awareness and training in suicide prevention.

The Positive Wellness Group is made up of representatives from the Finglas Suicide Network, Dublin City Council, Finglas Mental Health Association, The Finglas Centre, Finglas Safety Forum, HSE, Dublin North West Area Partnership, Finglas Youth Resource Centre, The Den, Pavee Point, Local Drug Task Force, Dublin City Sports & Wellbeing Partnership and the Community Policing Unit.

Positive Ageing Week:

This year's Finglas Positive Ageing Week takes place from Monday 25th September to Sunday 1st October 2017. There are a number of events taking place including the following:

Monday 25th September: Over 55s Table Quiz

Venue: WFTRA Hall at 2.00pm.

Wednesday 27th September: Senior Citizens Ball

Venue: Erin's Isle GAA Club at 8.00pm.

Please note: there is a charge of €5 per ticket for this year's event. The proceeds of the

ticket sales will go to the Finglas Conference of the St Vincent De-Paul Society.

Friday 29th September: Pool Competition

Venue: Merville Court Senior Citizens Complex.

Finglas Fun Day:

Dublin City Council in conjunction with Better Finglas, Finglas Youth Resource Centre, Crosscare, Tusla, Finglas Gardai and Dublin North West Area Partnership ran a Family Fun Day in Farnham Park on Friday 25th August 2017.

The event featured music, sport, dance workshops, art workshops, face painting and of course food. The event was organised to bring communities together for a fun filled afternoon, a number of residents from Balseskin Refugee Centre attended the event.

Approximately 750 people attended the event.







Street Feasts Finglas

Dublin City Council and Finglas Community & Social Development Section, in conjunction with Street Feast Ireland, organised a number of street parties in the Finglas area in June. A total of 18 street parties took place in the Finglas area. The purpose of the events is to bring neighbours together at a safe and family friendly event.

2018 Finglas Fright Night

Dublin City Council is currently working to deliver the "Finglas Fright Night Halloween Festival". The Festival has proven to be very popular over the years and has greatly assisted in reducing anti-social behaviour and bonfires in the area. The event will once again take place in the Finglas Civic Centre, Mellowes Road on 31st October 2017. Community input into the event is a vital part of its success.

<u>Dublin City Council Community/Informal Adult Education Grants Scheme 2018</u>
The grants scheme is now open. Closing dates for applications is Friday 27th October 2017. Completed applications must be returned to:

Community and Social Development Block 3, Floor 1 Civic Offices, Wood Quay. Dublin 8 Application forms for the 2018 Community Grant Scheme are available from Dublin City Council through their Local Area Offices, City Libraries and the Community & Social Development Section.

Applications can also be downloaded from Dublin City Council's website: www.dublincity.ie and are also available through Irish.

<u>Aidan Maher</u> Assistant Area Manager



The Chairman and Members of North West Area Committee.

Traveller Accommodation Unit Housing and Community Services Block 2, Floor 2, Civic Offices

Meeting: 19th September 2017

Item No: 6

Report on the Part VIII for the proposed rebuilding of a house at 8 Avila Park, Cappagh Road, Finglas, Dublin 11.

The Traveller Accommodation Unit lodged a Part VIII planning application concerning the proposed rebuilding of a house. The subject site, no. 8 Avila Park, is located within the Avila Park traveller accommodation site at the end of a cul-de-sac on the western side of Avila Park. The previous house on the site suffered substantial fire damage in 2009 and the site currently comprises the substructure and floor slab of the previous house, boundary walls, landscaping and services. Temporary accommodation is provided on site for the previous occupants.

The development, on behalf Dublin City Council, Housing & Community Services, Traveller Accommodation Unit is to rebuild a single storey 3-bedroom house on the site of a former house at 8 Avila Park, Finglas, Dublin 11. The site was previously occupied by a single-storey 3-bed house with a floor area of approx 63sqm, that was substantially damaged by fire. The site has been partially cleared to facilitate the proposed development.

It is proposed to construct a single storey, 3-bed house with a floor area of approx 91sqm. The house has a pitched roof with a maximum height of approx 4.8m. The proposed external finish matches existing houses within the Avila Estate. The house contains an open plan kitchen/living area, 3no double bedrooms, a bathroom and a storage room.

It is considered that by reason of the scale and layout of the house that the proposed development does not impinge on the residential or visual amenities of the area and that it does not result in undue overshadowing of neighbouring property. The development is considered acceptable.

Plans and particulars of the proposed development were available for inspection or could be purchased from 3rd July 2017 for a period of four weeks. Submissions or observations in relation to the proposed rebuilding of the house were also invited and the deadline for receipt of these was 4.30pm on 15th August 2017.

Following the passing of the above deadline, no third party submissions were received in relation to the application. As approval of a Part VIII application is a reserved function of the City Council, it is now our intention to bring the proposal to the October City Council meeting for formal approval.

Pat Teehan
Administrative Officer



To the Chairperson and Members of the North West Area Committee

Meeting: 19th September 2017

Item No: 12

PUBLIC DOMAIN REPORT

North West Area Complaints received via CRM

The CRM is the system used by DCC Customer Services Centre and all departments to log and track complaints. Please see details below of the number of complaints received / investigated and closed by the North West Area Office from 1st July to 31st August:

Type of Complaint	Count of Incidents
Abandoned Bicycles or Trolleys	2
Abandoned Vehicle Inspection	1
Community Cleanups	11
Homeless Materials	1
Illegal Dumping	211
Pothole	1
Report Dog Fouling DCC	2
Report Graffiti	11
Sweep Your Street	3
Water - Miscellaneous	1
Weed Control	7
Total	251

It is important to note that a significant number of additional complaints were also investigated as all area staff pick up complaints when carrying out daily duties but due to lack of resources all complaints are not logged.

Pride of Place Competition

IPB Pride of Place is an all-island competition that acknowledges the work that communities are doing all over the island of Ireland. The focus of the competition is about people coming together to shape, change and improve daily lives in their communities. IPB Pride of Place is a unique opportunity for community groups to be officially recognised on an all-island

basis for the valuable work undertaken in their local areas. Entry is by way of County, City, Borough or District Council nomination only.



Dublin City Council nominated the D11 Transformers to the IPB Pride of Place in the category of Urban Neighbourhood/Villages - Under 1,000 Population. Donal Connolly and William Beattie adjudicated on Tuesday 29th August 2017. Preparation for the adjudication began in the first week in May. Robert Murphy, Supervalu hosted the presentation in the Council Chamber on the day and Karen McKevitt and Tina Maher presented a wonderful story on the history of Ballymun which was prepared by Sinead O'Shea. Videos were shown of life in Ballymun as a result of the regeneration, work in the courts and the Youth Project. All filming was done thanks to Ballymun Communications. A presentation was also given on the story of the Youth Project. After a short break for refreshments we visited the music school where the children played music from various countries including Ireland, France and Germany. This was rounded off by a visit to view the splendid work done by the residents of Doon and Knowth Courts. Both the Ballymun and Finglas staff worked together to organise a very successful day.

City Neighbourhood Awards

The North West Area City Neighbourhood Awards were held on Thursday 7th September 2017 in Ballymun Civic Centre. The purpose of the City Neighbourhood Awards is to encourage residents, groups and businesses to play their part in making Dublin City an attractive place to live in and to foster a sense of community and pride within local areas. Over 90 entries were received this year in the North West Area and prizes were awarded in over 20 categories. Winners in each category go forward to represent the North West Area in the Citywide Competition which will be held on 21st September 2017 in Croke Park. Both the Public Domain and Community Staff in the North West worked together to organise a very successful evening.



Winners List

	Category	Winner		
1.	Schools Competition	1 st	St. Canice's GNS	
		Joint 2 nd	St. Brigid's GNS	
			Holy Spirit GNS	
2.	Residential - 1-150 dwellings	1 st	Knowth & Druid Court Residents	
		2 nd	Joe's Patch	
3.	Residential - Over 151 dwellings	1 st	Courtlands Residents Association	
		2 nd	Lakeglen Residents Association	
4.	Residential - Senior Citizen	1 st	Botanic Avenue Senior Citizen's Complex	
	Complex	2 nd	Kilshane Court Senior Citizen's Complex	
5.	Residential - Garden	1 st	40 Coultry Way – Rhonda Riordan	
		2 nd	44 Doon Court – Rebecca Hedderman	
6.	Residential - Open Green Space	1 st	Doon Court Environmental Group	
		2 nd	The Flower Pots	
7.	Residential - Community	1 st	Global Action Plan	
	Environment Initiative	2 nd	Glor na nGael	
8.	Residential - Allotment	1 st	Meakstown Allotments	
9.	Residential - Community	1 st	De Courcey Square Residents Association	
	Garden	2 nd	The Muck & Magic Community Garden	
10.	Residential - Urban Village	1 st	Phibsborough Tidy Towns	

		2 nd	Finglas Tidy Towns
11.	Residential - Mixed Use Street	1 st 2 nd	Ballymun Tidy Towns Finglas Tidy Towns
12.	Special Category – Individual Contribution	1 st Tina Maher & Terry Conway 2 nd Paddy Kinahan – Men's Shed St. Peter's C	
13.	Special Category - Best New Entry	1 st 2 nd	Belclare Way/Grove Residents Oak Park Environmental Group
14.	Special Category – Endeavour Award (Most Improved Entry)	1 st St. Peter's Environmental Group 2 nd St. Margaret's Traveller Community Associa	
15.	Special Category - Team Dublin Clean up Award	1 st 2 nd	Finglas Tidy Towns Doon Court Environmental Group
16.	Business – Shop Front	1 st 2 nd	Corrigan's Butchers The Rediscovery Centre
17.	Business – Business Environmental Initiative and Sustainability Initiative (Water Conservation/Energy Efficiency)	1 st	The Rediscovery Centre

Ongoing works in the NWA

Finger Post Signs

Decorative Finger Post signs were installed in the Drumcondra/Glasnevin area. They have been erected at locations listed below in both English and as Gaeilge.

- 1. Whitworth Road/Drumcondra Road junction (in front of restaurant).
 - Croke Park
 - National Botanic Gardens
 - Glasnevin Cemetery.
- 2. St Alphonsus Road/Drumcondra Road junction (on concrete beside grass verge).
 - St Columba's Church
 - St Alphonsus Road Monastery
- 3. Drumcondra Road (green area on Christmas Tree site).
 - Library
 - Griffith Park
 - National Botanic Gardens
 - DCU St Patrick's Campus
- 4. Botanic Avenue/Mobhi Road Junction (on grass verge beside no. 27 Botanic Avenue).
 - Griffith Park
 - National Botanic Gardens
 - Bon Secours Hospital

The new signage will both enhance the appearance of the area and ensure that those who journey through it will be very aware of the place name of one of the most attractive locations within our area.





Enhancement Works

Bollards have been painted along Fitzmaurice Road at the junction off Glasilawn Avenue. Enhancement works were already carried out earlier this year when we placed a number of planters, and carts at this shopping area. The Public Domain Team in partnership with the Residents Association of Glasilawn Avenue/Road have greatly enhanced the area with planters, planting around trees and signage. This work has proven to be very successful and the residents of the area have complemented the work carried out.





IBAL Report

Ballymun: 35th out of 40 towns/cities surveyed. Moderately Littered.

Ballymun had improved considerably over last year, with no litter black spots but a number of heavily littered sites. Some specific sites were much improved e.g. the Recycle Facility on Ballymun Road and residential area of Gateway Crescent – the latter wasn't litter free but was much improved. Poppintree Park, Ballymun United FC and Ballymun Civic Centre were all top ranking – they were very well presented and maintained. Balbutcher Lane/Balcurris Park West and Sports and Fitness Ballymun were both heavily littered.

The report also stated; "dumping appears to be on the increase, and the more we ask people to pay for waste disposal the greater an issue it is likely to be come. It may not be as widespread, but dumping is the new litter in many respects."

The business group concurs with the "polluter pays" principle behind the mandatory pay-byweight collection system, but believes some of the monies raised should be ring fenced for councils to tackle the increased dumping that will result from people looking to evade the charges.

The Public Domain Officer met with the Waste Management Inspector with responsibility for the Ballymun Area on the 12th September, 2017. A review of the document took place and a plan was agreed to move forward with recommendations from the IBAL Report.

North Road

A large amount of complaints have been received regarding anti-social behaviour at the green area on the old North Road. A number of meetings have taken place with Dublin City Council Officials, Residents and Public Representatives. It was agreed at the last meeting that the Public Domain Team would undertake to make arrangements to increase security measures at this location. A contractor has been appointed to retrofit a fence along the lower end of the footbridge and also to increase the height of the lower fence that runs along North Road. It was also agreed to erect a fence at two locations along the main Finglas Road side. Anti Climbing paint will also be used at certain locations. When this work is completed the area will be monitored and if necessary further actions will be taken in agreement with local residents.

Safety Enhancement

There is a long standing problem of scrambler motor cycles illegally mounting footpaths in the Kippure Park Estate and out onto St. Helena's Road. There are also regular illegal dumping occurrences at this location. This poses a serious hazard to pedestrians. In order to alleviate this problem at the St. Helena's Road/Kippure Park Dublin City Council has recently installed a railing at the green area on St. Helena's Road. The effect of this installation will be to allow pedestrians and wheelchair users access the path, while preventing motor cycles illegally travelling at speed and illegal dumping on the green area. It is anticipated these works will reduce hazards to pedestrians at this location.

Control of Horses

The North West Area has experienced a lot of issues with horses roaming free. The Public Domain Team have been in regular contact with the Control of Horses Section and the Contractor to have these horses removed. They have had limited success to date.

The contractor has informed the Council they are no longer providing this service. It is hoped to have a new contractor in place by October.



Weed Spraying Programme

The second round of weed spraying commenced in the North West Area in the first week of September. These works are conducted by Greentown Environmental. To date, areas in Finglas and Ballymun have been sprayed with the rest of the area due for completion in the coming weeks. The effectiveness of the spraying will be monitored.

PATRICK SMITH
A/PUBLIC DOMAIN OFFICER



The Chairman and Members of North West Area Committee.

Meeting: 19th September 2017

Item No: 13

Dublin City Sport and Wellbeing Partnership Report

Great Dublin Bike Ride / Bike for Life

This fantastic event, supported by DCSWP, takes place on Sunday 24th September and comprises of a 60k or 100k cycle around North Dublin, finishing to great fanfare in Smithfield Square. It is open to cyclists of all abilities and any of our Sports Officers who are delivering a Bike for Life Course in their area will have the opportunity to obtain free registrations for the participants involved.

• Older Adults Sports Day

DCSWP's annual Older Adult Sports Day will take place on Wednesday, 27th September, in Trinity College. Sports Officers from across the city will bring groups along to the event, and in turn will compete in various activities in a fun and positive environment.

- As part of Positive Ageing Week, Finglas Older Adult Sports Day will take place on 5th October in Erin's Isle GAA club from 11am to 3pm. The event will include a variety of activities including tai chi, chair aerobics, line dancing and pitch & putt.
- As part of Finglas Positive Wellness Fortnight a 5K 'Wellness Walk' will take place on Thursday 21st September. Open to the general public, the walk will promote gentle physical activity and positive mental health. Commencing at Tolka Valley Park, the walk will continue through the Finglas Biodiversity Park. Refreshments will be served afterwards in The Den, St. Helena's Road, Finglas.
- The 'Forever Fit' Programme in Finglas commenced on 18th September and will continue through until December 2017. In conjunction with St. Helena's Resource Centre and Tír na nÓg group, a varied programme of activities will be delivered every Monday and Wednesday between 2pm and 4pm. The programme is aimed at older adults and will focus on activities to improve balance, co-ordination and fall prevention.

Whitehall Pétanque Group

- The group meets every Wednesday morning in Ellenfield Park at the petanque court (near the astro pitches) from 10am - 11am. This is an older adult group who are always looking for new members to join them for a game and a chat in an informal and friendly atmosphere. Beginners welcome!
- Both Ballymun and Finglas Sports & Fitness Centres have commenced a full programme of swimming lessons this month.

FAI/DCSWP Football Development Officers - Update

 Following on from the cessation of the Project Futsal Ballymun/Finglas ETB Hub and FAI Summer Camps, the FAI/DCSWP Development Officers will be focusing on reengaging with all of the relevant stakeholders in the area. Details of planned programmes and activities to follow in next month's report.

Boxing

The AIBA/DCSWP Boxing Development Officer for the area has now commenced
the rollout of the 'Startbox Bronze' programme in both Primary and Secondary (TY
level) schools in the Finglas, Ballymun and Whitehall areas. These are non-contact
sessions and the aim is to introduce students to the sport and put anyone who
displays talent or an appetite to pursue things further in touch with their local club.

Rowing

• Get Going ... Get Rowing

This initiative, jointly supported by DCSWP, Sport Ireland, Healthy Ireland, Active School Flag and Trinity College, has been successfully rolled out for a number of years by Rowing Ireland's Leinster Women's Development Officer, Michelle Carpenter. This is a 4/6 week school's programme for girls (second level). Rowing Ireland provide rowing machines and a community coach to the schools.

A Transition Year Programme gives students the opportunity to get on the first step of the coaching ladder and enables them to be involved in a youth leadership role, working in a fun and interactive environment with younger students and hence, bringing value to the school.

Olympic Values Education Programme (accompanies above programme)
 Students will be taught values such as fair play, respect, dignity etc... through rowing. Get Going ... Get Rowing will be the first programme in Ireland to roll this out.

Taster Sessions

As part of European Week of Sport (September 23rd – 30th), a number of 'on the water' taster sessions will be delivered at various locations. These sessions will be open to anyone of any age who wishes to try their hand at rowing.

- Phoenix Rowing Club: A recreational rowing club for adults based in Dublin
 Municipal Rowing Centre. The club is purely aimed at getting people on the water to
 enjoy the activity and surrounding environs of the Memorial Gardens, Phoenix Park
 and River Liffey. No previous experience required and members can progress at their
 leisure to a level of their comfort and choosing.
- Active Age Rowing Tuesdays and Fridays from 12.20pm 1.30pm in Dublin City Municipal Rowing Centre, for new and on-going participants aged 55 and over. No previous experience required.

Cricket Development Officer Update

 Our Cricket Development Officer is liaising with DCSWP Sports Officers in the area to plan programmes for the period September to Christmas.

- School coaching visits will re-commence in the following schools in late September (days and times tbc):
- St. John Bosco Boys Junior School
- St. Declan's College, Cabra West
- We will be providing coaching sessions to the newly established Poppintree Cricket Club on Saturdays from 2pm - 4pm in Poppintree Community Sports Centre (starting early October).
- Provincial cricket sessions start back in early October on Friday nights from 5pm -9.30pm in North County Cricket Club, where we have a number of players from the North West Area involved in these sessions. Players are between 10 and 18 years.

Contact details

Shauna McIntyre, Dublin City Sport & Wellbeing Partnership Manager: shauna.mcintyre@dublincity.ie

Antonia Martin, DCSWP Programmes & Services Development Manager: antonia.martin@dublincity.ie

Paul Donnelly, Sports Officer: paul.donnelly@dublincity.ie
Michelle Waters, Sports Officer: michelle.waters@dublincity.ie
John McDonald, Sports Officer: john.mcdonald@dublincity.ie
Eileen Gleeson, Sports Officer: eileenb.gleeson@dublincity.ie

Jamie Wilson, FAI Football Development Officer: jamie.wilson@fai.ie
Paul Whelan, FAI Football Development Officer: paul.whelan@fai.ie
Oisin Fagan, Boxing Development Officer: oisinfagan@gmail.com

Fintan McAllister, Cricket Development Officer: fintan.mcallister@cricketleinster.ie
Stephen Maher, Rugby Development Officer: stephen.maher@leinsterrugby.ie

Alan Morrin Staff Officer



The Chairman and Members of North West Area Committee.

Meeting: 19th September 2017

Item No: 14

<u>Traffic Service Requests,</u> <u>Status Report at 15th August 2017,</u> <u>North West Area Committee Meeting, 19th September 2017</u>

Please note that to ensure continued efficient operation of the Sharepoint database system it has become necessary to archive all completed items up to and including 31/12/16. Therefore these items are not reflected in the Status Report.

Traffic Advisory Group (TAG) Service Request Statistics

*Total TAG Requests received 01/01/17 to	
15/08/17 (including duplicate requests)	258
of which completed	123

No. Requests received since previous report (i.e. between 16/06/16 and 15/08/17).	38
Total Requests received and currently open on Sharepoint since 1 st January, 2013 (not including secondary/duplicate requests. Number of secondary requests indicated in	
separate column)	346

Breakdown of Requests currently open on Sharepoint

Stage 1	ı
Stage 2	263
Stage 3	5
Stage 4	57
Stage 5	21

Non TAG Service Requests Statistics

Total Non- TAG Requests received since 1 st	
	577

of which Requests Completed	386
Total Requests currently received and open	
on Sharepoint since 1 st January, 2013 to	
15/06/17	282

Traffic Advisory Group Status Reports

Explanation of Stages:

- Stage 1 Set up file, Assignment to Engineer, etc
- Stage 2 Assessment, Site surveys, review statutory orders, etc
- Stage 3 Consultations, with Garda, Dublin Bus, Luas, NTA, Local residents / businesses, etc
- Stage 4 Decision, TAG group, statutory orders, etc
- Stage 5 Implementation, signs, lines, construction, signal changes, certifications, etc

•

Item	Ref	Road	Post- code	Topic	Request Description	Date Re'd	SR Status	No. Secondar y Requests
1	10580	FAUSSAGH AVENUE (NW- EA)	D7	Traffic Calming	update on traffic calming request at this junction	11/02/2014	Stage 2	0
2	11475	SKREEN ROAD (NW-EA)	D7	Traffic Lights	at the junction of Navan Road.	01/04/2014	Stage 2	1
3	11921	MILLMOUNT AVENUE (NW- EA)	D9	Buildout	on the road.	24/04/2014	Stage 4	0
4	12043	COLLINS DRIVE (NW-EA)	D11	Zebra Crossing	at the junction of Glasaree Road.	29/04/2014	Stage 2	0
5	12227	BALBUTCHER LANE (NW-EA)	D11	Traffic Lights	at Carton Close/ Carton Court/Carton Road.	12/05/2014	Stage 2	0
6	12405	STORMANSTO WN ROAD (NW- EA)	D11	Speed Ramps	additional ramp on the road.	12/05/2014	Stage 5	0
7	12406	BALLYGALL ROAD EAST (NW-EA)	D11	Cycle Track	on both sides of the road.	12/05/2014	Stage 2	0
8	12611	SAINT HELENA'S ROAD (NW-EA)	D11	Pedestrian Crossing	south of Tesco's	26/05/2014	Stage 2	0
9	12612	SAINT HELENA'S ROAD (NW-EA)	D11	Pedestrian Crossing	at the junction of Tolka Valley Road.	26/05/2014	Stage 2	0

10 12906	FINGLAS ROAD (NW-EA)	D11	Disabled Parking Bay (General)	and rescindment of Pay and Display Parking at the parking bay nearest the pedestrian lights to facilitate the Museum.	23/06/2014	Stage 2	0
11 13337	CLAREMONT COURT (NW- EA)	D11	Pedestrian Crossing	on Claremont Court at the junction of Finglas Road.	22/07/2014	Stage 2	0
12 13970	SWORDS ROAD (NW-EA)	D9	Traffic Lights	at the exit to Elmhurst Nursing Home on Swords Road.	05/09/2014	Stage 2	0
13 14545	BALLYBOGGA N ROAD (NW- EA)	D11	Pedestrian Refuge Island	at the junction of Ballyboggan Road and Broombridge Road.	06/10/2014	Stage 5	0
14 14626	RATOATH ROAD (NW-EA)	D7	Traffic Calming	on Cabra and Finglas ends of the road.	21/10/2014	Stage 2	1
15 14627	FAUSSAGH AVENUE (NW- EA)	D7	Traffic Calming	on the road.	21/10/2014	Stage 2	5
16 14628	NEPHIN ROAD (NW-EA)	D7	Traffic Calming	on the road.	21/10/2014	Stage 2	0
17 15215	BALBUTCHER LANE (NW-EA)	D11	Pedestrian Crossing	At the Community Centre, near Carton Road.	04/11/2014	Stage 2	6
18 15352	ALBERT COLLEGE LAWN (NW-EA)	D9	Pay & Display & Permit Parking	Request for parking restriction as above.	12/11/2014	Stage 2	4
19 15450	WELLMOUNT ROAD (NW-EA)	D11	Engineer Query	Erection of mirrors, and/or "Danger Vehicles Exiting" markings at main exit to St. Michael's Secondary School.	18/11/2014	Stage 4	0
20 15556	SHANTALLA ROAD (NW-EA)	D9	One-Way System	at the service road at the shops.	26/11/2014	Stage 2	0
21 15649	FAUSSAGH AVENUE (NW- EA)	D7	Pedestrian Crossing	Request for pedestrian crossing at above.	01/12/2014	Stage 2	0
22 15846	SYCAMORE PARK (NW-EA)	D11	Pedestrian Crossing	Request for Pelican Crossing at the junction of Sycamore Park and Sycamore Road.	16/12/2014	Stage 2	0
23 15866	SHANTALLA ROAD (NW-EA)	D9	Disabled Parking Bay (General)	outside The Haven Pharmacy, 2, Shantalla Road.	12/12/2014	Stage 2	0
24 16071	OLD FINGLAS ROAD (NW-EA)	D11	School Warden	To relocate the existing School Warden to the pedestrian gate of St. Brigid's GNS.	12/01/2015	Stage 2	1

25	16259	ULSTER STREET (NW- EA)	D7	Double Yellow Lines (Extend)	on Ulster Street at Connaught Street junction.	20/01/2015	Stage 2	0
26	16459	CARNLOUGH ROAD (NW-EA)	D7	Traffic Calming	on the road.	02/02/2015	Stage 2	2
27	16519	VILLA PARK GARDENS (NW-EA)	D7	Parking Prohibition	Request for Double Yellow Lines or Single Yellow Line.	04/02/2015	Stage 2	2
28	16529	CONNAUGHT STREET (NW- EA)	D7	Speed Ramps	on the road.	05/02/2015	Stage 2	0
29	16544	GLASANAON ROAD (NW-EA)	D11	Pedestrian Crossing	at Gaelscoil Ui Earcain.	05/02/2015	Stage 2	2
30	16592	IONA ROAD (NW-EA)	D9	Pay & Display & Permit Parking	On the un-named road that connects Iona Road to Lindsay Road.	05/11/2014	Stage 2	0
31	16706	MILLMOUNT AVENUE (NW- EA)	D9	Pay & Display & Permit Parking		17/02/2015	Stage 2	0
32	16726	WALSH ROAD (NW-EA)	D9	Traffic Calming	request for additional traffic calming.	16/02/2015	Stage 2	3
33	16875	FAUSSAGH ROAD (NW-EA)	D7	Speed Ramps	on the road.	05/02/2015	Stage 2	1
34	16876	FAUSSAGH AVENUE (NW- EA)	D7	Speed Ramps	on the road.	07/02/2015	Stage 2	0
35	16889	DRUMCONDRA ROAD UPPER (NW-EA)	D9	No Right Turn	from Millmount Avenue onto Drumcondra Road.	24/02/2015	Stage 4	0
36	17007	RATOATH ROAD (NW-EA)	D7	Traffic Calming	from the roundabout at Drumcliffe Road up to Cabra cross.	02/03/2015	Stage 2	0
37	17010	SYCAMORE ROAD (NW-EA)	D11	Traffic Calming	on the road.	02/03/2015	Stage 2	0
38	17798	FINGLAS ROAD (NW-EA)	D11	Yellow Box	inbound at the pedestrian crossing at the junction of Ballyboggan Road.	23/04/2015	Stage 2	0
39	17800	FINGLAS ROAD (NW-EA)	D11	No U Turn	outbound at the junction of Ballyboggan Road, preventing a U Turn onto the inbound lane.	23/04/2015	Stage 2	0
40	18079	COOLGREENA ROAD (NW-EA)	D9	School Ahead Sign	on Coolgreena Road and Coolatree Park.	08/05/2015	Stage 2	0
41	18082	BEAUMONT ROAD (NW-EA)	D9	No Right Turn	from Beaumont Road onto Coolgreena Road, during morning peak.	08/05/2015	Stage 2	1
42	18154	MCKEE PARK (NW-EA)	D11		at entrance.	19/05/2015	Stage 2	0

			1	1			1	1
43	18161	WALSH ROAD (NW-EA)	D9	Pedestrian Crossing	facing Griffith Park.	19/05/2015	Stage 2	3
44	18421	WILLOW PARK CRESCENT (NW-EA)	D11	Pedestrian Crossing	at the shops.	29/05/2015	Stage 2	0
45	18422	WILLOW PARK CRESCENT (NW-EA)	D11	Pedestrian Refuge Island (Rescind)	at the shops.	29/05/2015	Stage 2	0
46	18424	WILLOW PARK ROAD (NW-EA)	D11	Double Yellow Lines	at the junction of Willow Park Crescent.	29/05/2015	Stage 4	0
47	18624	VALEVIEW CRESCENT (NW-EA)	D11	Speed Ramps	request for speed ramps on Valeview Crescent.	16/06/2015	Stage 4	0
48	18641	GROVE ROAD (NW-EA)	D11	Stop Sign	Request to have YIELD sign changed to STOP sign at end of Grove Road Glasnevin	12/06/2015	Stage 5	0
49	18715	FARNHAM DRIVE (NW-EA)	D11	Pedestrian Crossing	crossing to the pitches.	16/06/2015	Stage 4	0
50	18766	FITZMAURICE ROAD (NW-EA)	D11	Pedestrian Crossing	Pedestrian crossing at the shops on Fitzmaurice Rd, at junction with Ballygall Rd East.	17/06/2015	Stage 2	6
51	18831	DRUMCONDRA ROAD LOWER (NW-EA)	D9	Stop Sign	and rescindment of 'Yield' Sign on the cycle lane at the entrance to the Archbishop's House.	22/06/2015	Stage 4	0
52	18851	CABRA DRIVE (NW-EA)	D7	No Parking	request for No Parking/Double Yellow Lines on the north west corner of the entrance road to Cabra Drive from the Old Cabra Road	24/06/2015	Stage 4	0
53	18913	SHANDON PARK (NW-EA)	D7		Request for Children Crossing sign at above locations and also Shandon Gardens	24/06/2015	Stage 2	0
54	18957	BOTANIC ROAD NW-EA)	D9	Yellow Box	Request for yellow box at junction of the Smurfit site on Botanic Road	30/07/2015	Stage 2	0
55	19020	BLACKHORSE AVENUE (NW- EA)	D7	Pedestrian Crossing	in the vicinity of Cabra Gate entrance to the Phoenix Park.	03/07/2015	Stage 2	0
56	19029	WALSH ROAD (NW-EA)	D9	Speed Ramps	Request for additional speed ramps	06/07/2015	Stage 2	1
57	19172	NAVAN ROAD (NW-EA)	D5	Single Yellow Line	in the vicinity of No. 52	21/07/2015	Stage 2	0

58	19184	PLUNKETT ROAD (NW-EA)	D11	Speed Ramps	Speed ramps requested for Plunkett Road	16/07/2015	Stage 4	0
59	19433	DRUMCONDRA ROAD UPPER (NW-EA)	D9	Yellow Box	at the entrance to the Nest Crèche/Skylon Hotel.	30/07/2015	Stage 2	0
60	19514	CLUNE ROAD (NW-EA)	D11	Speed Ramps	on the road.	05/08/2015	Stage 4	0
61	19625	DRUMCONDRA ROAD UPPER (NW-EA)	D9	Yellow Box	Outside the northern vehicular entrance to St. Patrick's College.	13/08/2015	Stage 2	0
62	19694	KINVARA DRIVE (NW-EA)	D7	Traffic Calming	Traffic calming measures for Kinvara Drive.	17/08/2015	Stage 2	4
63	19699	GRIFFITH DOWNS (NW- EA)	D9	Engineer Query		17/08/2015	Stage 2	4
64	19725	FINGLAS PARK (NW-EA)	D11	Traffic Calming	on the long straight section.	15/09/2015	Stage 2	3
65	19726	WOODHAZEL WAY (NW-EA)	D11	Traffic Calming	at the junction of Woodhazel Way and Woodhazel Close.	15/09/2015	Stage 2	1
66	19755	HAMPSTEAD PARK (NW-EA)	D9	Traffic Calming	Request for traffic calming measures	21/08/2015	Stage 2	0
67	19835	WALSH ROAD (NW-EA)	D9	Cul-De-Sac	Request for northern ends of above roads to be blocked off (cul de sacs to be put in place).	26/08/2015	Stage 2	0
68	19907	BOTANIC AVENUE (NW- EA)	D9	Yellow Box	Yellow Boxes for Botanic Avenue.	31/08/2015	Stage 2	0
69	19908	BOTANIC AVENUE (NW- EA)	D9	Filter Light	Filter light for junction of Saint Mobhi Rd & Botanic Ave.	31/08/2015	Stage 2	1
70	19910	RATOATH ROAD (NW-EA)	D7	School Ahead Sign	request for school ahead signs to be placed on Ratoath Road in Cabra, two schools - Saint Catherine's and Saint Dominic's	01/09/2015	Stage 2	0
71	19927	LORCAN ROAD (NW-EA)	D9	Pedestrian Crossing	Install pedestrian lights at corner of Lorcan Rd.	01/09/2015	Stage 2	0
72	19928	SWORDS ROAD (NW-EA)	D9	Pedestrian Crossing	Pedestrian crossing, or warning sign, at slip road from McDonalds in OMNI Centre onto the Swords Rd.	01/09/2015	Stage 2	0
73	19949	RATOATH ROAD (NW-EA)	D7	Yellow Box	Request for yellow box at top end of above road at Cabra Cross	02/09/2015	Stage 2	0

74	20174	BOTANIC AVENUE (NW- EA)	D9	Traffic Calming	reps for review of traffic management on Botanic Avenue	15/09/2015	Stage 2	0
75	20185	DRUMCONDRA ROAD LOWER (NW-EA)	D9	Bus Lane	on the bridge over the Tolka, outbound.	15/09/2015	Stage 4	1
76	20190	TOLKA VALLEY ROAD (NW-EA)	D11	Roundabout	at the junction of Ratoath Road.	15/09/2015	Stage 2	0
77	20278	SILLOGE ROAD (NW-EA)	D11	Pedestrian Crossing	Request for pedestrian crossing at Holy Spirit school	21/09/2015	Stage 2	0
78	20317	DINGLE ROAD (NW-EA)	D7	Traffic Calming	Request for speed ramps or traffic calming measures on Dingle Road	21/09/2015	Stage 2	0
79	20379	BALLYMUN ROAD (NW-EA)	D9	Disabled Parking Bay (General)	Request by Cllr to have a disabled parking bay outside the Supervalu shop on Ballymun road.	23/09/2015	Stage 2	0
80	20385	CABRA GROVE (NW-EA)	D7	Double Yellow Lines	along the left-hand side as you enter from Cabra Road, up as far as the curve.	24/09/2015	Stage 5	1
81	20494	DANE ROAD (NW-EA)	D11	Speed Ramps	Request for speed ramps on St Josephs Way, off Dane Road, beside Cairn Court	30/09/2015	Stage 4	0
82	20522	GLASANAON ROAD (NW-EA)	D11	Double Yellow Lines	Request for double yellow lines outside Gaelscoil ui Earcain	01/10/2015	Stage 2	0
83	20568	PHIBSBOROUG H ROAD (NW- EA)	D7	Yellow Box	Request for yellow box at entrance to Bective Square Apartment complex at junction with Phibsborough road	05/10/2015	Stage 2	0
84	20630	SCRIBBLESTO WN AVENUE (NW-EA)	D11	Traffic Calming	within the Scribblestown Estate.	20/10/2015	Stage 2	4
85	20677	THE THATCH ROAD (NW-EA)	D9	Double Yellow Lines	at entrance beside No.13.	20/10/2015	Stage 4	0
86	20704	DELVILLE ROAD (NW-EA)	D11	Stop Sign	at the junction of Delville Road and St Pappin's Road.	20/10/2015	Stage 5	0
87	20706	RATOATH ROAD (NW-EA)	D7	Right Turn Filter Light	from Ratoath Road onto Navan Road.	20/10/2015	Stage 2	1

88	20729	KINVARA AVENUE (NW- EA)	D8	Pedestrian Crossing	Request from area office from Navan Rd community council for pedestrian lights at Kinvara Avenue and Ashtown Grove.	12/10/2015	Stage 2	0
89	20739	ASHTOWN GROVE (NW- EA)	D7	Pedestrian Crossing	at the junction of Ashtown Grove and Navan Road.	09/10/2015	Stage 2	0
90	20794	COLLINS AVENUE (NW- EA)	D11	Yellow Box	to review traffic at the pedestrian lights at junction of Collins Avenue and Ballymun Road.	20/10/2015	Stage 2	0
91	20848	PARKGATE STREET (NW- EA)	D8	Loading Bay	Outside 25 Parkgate Street, Dublin 8.	16/10/2015	Stage 2	0
92	20861	HOME FARM ROAD (NW-EA)	D3	Cycle Track	New Cycle Track between Homefarm Road and Griffith Avenue. Cycle track does not leave enough room for pedestrians	14/10/2015	Stage 2	0
93	20868	CONNAUGHT STREET (NW- EA)	D7	Disabled Parking Bay (Residential)	To determine whether the road is high demand or not in relation to the level of parking occupancy for the provision of a bay outside No. 37. Pay and Display and Permit Parking will have to be rescinded.	19/10/2015	Stage 2	0
94	20963	FERGUSON ROAD (NW-EA)	D9	Speed Ramps (Rescind)	on the road.	20/10/2015	Stage 2	0
95	20991	NAVAN ROAD (NW-EA)	D7	No Parking	Request to disallow parking outside crèche at 351a Navan Rd.	22/10/2015	Stage 2	0
96	20995	SAINT MARGARET'S ROAD (NW-EA)	D11	Pedestrian Crossing	Upgrade of the roundabout at LIDL and if the upgrade is warranted.	19/10/2015	Stage 2	0
97	21057	COLLINS AVENUE (NW- EA)	D9	Yellow Box	at the exit of Whitehall Church at Collins Avenue.	27/10/2015	Stage 2	1

98	21076	MANNIX ROAD (NW-EA)	D9	Cul-De-Sac	To make Mannix Road a Culde-Sac, between the rear entrance to Mannix Road and the Hollybank Road entrance.	28/10/2015	Stage 2	0
99	21094	GLASNEVIN AVENUE (NW- EA)	D9	Pedestrian Crossing	To review the Pedestrian Crossings at the junction of Glasnevin Avenue/Collins Avenue/Ballymun Road.	28/10/2015	Stage 2	0
100	21097	OLD FINGLAS ROAD (NW-EA)	D11	School Warden	at St. Mary's Faith Secondary School.	28/10/2015	Stage 2	0
101	21100	SAINT PAPPIN ROAD (NW-EA)	D11	Parking Prohibition	at the western junction of Dean Swift Road and St. Pappin's Road.	28/10/2015	Stage 2	0
102	21107	OLD CABRA ROAD (NW-EA)	D7	Traffic Calming	To review the traffic calming measures on the road.	27/10/2015	Stage 2	0
103	21181	OLD FINGLAS ROAD (NW-EA)	D11	Pedestrian Crossing	at the entrance to St. Mary's School.	29/10/2015	Stage 2	2
104	27737	DRUMCONDRA ROAD UPPER (NW-EA)	D1		on Drumcondra Road Upper at the junction with The Village.	17/11/2015	Stage 2	0
105	27741	SANTRY AVENUE (NW- EA)	D9	Traffic Lights	at the junction of Santry Avenue and Forestwood Estate.	17/11/2015	Stage 2	0
106	27754	BELCLARE AVENUE (NW- EA)	D11	Traffic Calming	at No. 13.	10/11/2015	Stage 2	0
107	27825	RIVER ROAD (NW-EA)	D15	Double Yellow Lines	on the bend.	12/11/2015	Stage 4	1
108	27921	FINGLAS ROAD (NW-EA)	D11	Electric Car Bay	Finglas road north of junction with Tower view Cottages, opposite cemetery, the 2nd and 3rd spaces.	19/11/2015	Stage 2	0
109	28133	BOTANIC ROAD NW-EA)	D9	No Right Turn	from Botanic Avenue onto St. Mobhi Road, during evening peak hours.	26/11/2015	Stage 2	0
110	28152	HOME FARM ROAD (NW-EA)	D9	Loading Bay	outside Homepharm Pharmacy, No. 45a.	24/11/2015	Stage 2	0
111	28154	HOME FARM ROAD (NW-EA)	D9	Disabled Parking Bay (General)	outside Homepharm Pharmacy, No. 45a.	24/11/2015	Stage 4	3
112	28158	MCKEE AVENUE (NW- EA)	D11	Double Yellow Lines (Extend)	on either side of the entrance to Heath Square.	26/11/2015	Stage 4	0

113 281	97 CONYNGHAM ROAD (NW-EA)	D8	Parking Prohibition	and rescindment of Pay and Display Parking along Longmeadow Apartments.	30/11/2015	Stage 2	1
114 283	41 LINDSAY GROVE (NW- EA)	D9	Parking Prohibition	at the Prospect Road, end of the road.	17/11/2015	Stage 2	0
115 283		D11	Stop Sign	Stop/Yield sign at the back of Poppintree Sports Complex and Gallaun Road.	15/12/2015	Stage 4	0
116 283	GLASNEVIN AVENUE (NW- EA)	D9	Continuous White Line	from the junction with Ballymun Road as far as 30/32.	15/12/2015	Stage 5	0
117 283	KILSHANE ROAD (NW-EA)	D11	Traffic Calming	on the road, adjacent to No.	07/12/2015	Stage 2	1
118 284	FINGLAS ROAD (NW-EA)	D11	Pedestrian Crossing	Pedestrian Crossing/improve traffic flow at Finglas Road roundabout and Finglas Village junction.	15/12/2015	Stage 2	0
119 285	GLENTIES PARK (NW-EA)	D11	Pedestrian Crossing	On Glenties Park at Cardiffsbridge Road junction.	15/12/2015	Stage 2	0
120 286	SHANLISS ROAD (NW-EA)	D9	Traffic Calming		11/01/2016	Stage 2	1
121 286	BALBUTCHER LANE (NW-EA)	D11	Traffic Calming	from the old Shopping Centre to Poppintree.	11/01/2016	Stage 2	0
122 287	DALCASSIAN DOWNS (NW- EA)	D11	Double Yellow Lines	and rescindment of Pay and Display and Permit Parking opposite Nos. 11-14.	07/01/2016	Stage 2	0
123 287	BOTANIC ROAD NW-EA)	D9	Traffic Lights	To move the traffic lights on Botanic Road to just before the Lindsay Road junction.	18/11/2015	Stage 2	0
124 287	BOTANIC ROAD NW-EA)	D9	Speed Ramps	on Botanic Road just before the Lindsay Road junction.	18/11/2015	Stage 2	0
125 287	COLLINS AVENUE (NW- EA)	D9	Engineer Query	To review of the junction turning left from Collins Avenue West onto Swords Road.	11/01/2016	Stage 2	0
126 288	ASHINGTON AVENUE (NW- EA)	D7	Pedestrian Crossing	on the road.	19/01/2016	Stage 2	0
127 288		D7	Parking Prohibition	various as part of Blackhorse Avenue Scheme.	12/01/2016	Stage 5	1

128	28816	DALCASSIAN DOWNS (NW- EA)	D11	Pay & Display & Permit Parking	Request to review the Pay and Display and Permit Parking opposite Nos. 12-14.	11/01/2016	Stage 2	0
129	29011	SHANDON PARK (NW-EA)	D7	Double Yellow Lines (Extend)	from the Shandon Gardens junction.	18/01/2016	Stage 2	-1
130	29016	WOODHAZEL CLOSE (NW- EA)	D9	Parking Prohibition	Parking prohibitions for Woodhazel Close, Ballymun.	16/01/2016	Stage 2	1
131	29049	KEMPTON WAY (NW-EA)	D7	Double Yellow Lines (Extend)	on Kempton Way.	19/01/2016	Stage 2	0
132	29062	BOTANIC AVENUE (NW- EA)	D9	Disabled Parking Bay (Rescind Residential)	outside No. 88 and replace with Pay and Display and Permit Parking.	20/01/2016	Stage 2	0
133	29302	MARLBOROUG H MEWS (NW- EA)	D7	Parking Prohibition	on the road.	01/02/2016	Stage 2	0
134	29372	DUNARD ROAD (NW-EA)	D7	Double Yellow Lines	DYLs for Dunard Rd, close to Tesco's, on the corners heading into the cul-de-sac at Nos. 78 & 50.	04/02/2016	Stage 4	0
135	29524	LARKHILL ROAD (NW-EA)	D9	Speed Ramps		17/02/2016	Stage 2	0
136	29527	BALLYMUN ROAD (NW-EA)	D11	Yellow Box	Yellow box at above junction	09/02/2016	Stage 2	0
137	29837	RATOATH ROAD (NW-EA)	D7	Parking Prohibition	Parking restrictions outside no.287 Ratoath Road	19/02/2016	Stage 2	0
138	29882	SHANTALLA DRIVE (NW-EA)	D9	Speed Ramps	Speed ramps on the road	23/02/2016	Stage 2	0
139	29965	SAINT HELENA'S ROAD (NW-EA)	D11	Double Yellow Lines	from the junction of St. Helena's Drive to the rear entrance to Tesco Clearwater.	26/02/2016	Stage 2	0
140	29969	TOLKA VALLEY ROAD (NW-EA)	D11	Pedestrian Crossing	for safe crossing for disabled people to cross the disabled entrance to Tolka Valley Park.	29/02/2016	Stage 2	0
141	30002	BALLYGALL ROAD WEST (NW-EA)	D11	Yellow Box	Request for yellow box at above junction.	29/02/2016	Stage 2	0
142	30003	DALCASSIAN DOWNS (NW- EA)	D11	Double Yellow Lines	outside the houses.	29/02/2016	Stage 2	0
143	30046	SAINT PATRICK'S PARADE (NW- EA)	D9	Pay & Display & Permit Parking	on the road, from St. Patrick's Road to St. Columba's Road Upper.	02/03/2016	Stage 4	2

144	30099	GRIFFITH AVENUE (NW- EA)	D11	Yellow Box	at the junction of Ballygall Road East.	04/03/2016	Stage 2	0
145	30111	FITZMAURICE ROAD (NW-EA)	D11	Pedestrian Crossing	outside the Credit Union	04/03/2016	Stage 2	2
146	30260	LARKHILL ROAD (NW-EA)	D9	One-Way System	Weekdays, at school collection and drop off times.	10/03/2016	Stage 2	0
147	30313	SAINT PAPPIN ROAD (NW-EA)	D11	Traffic Lights	at the junction of Stormanstown Road.	15/03/2016	Stage 2	0
148	30366	SAINT JOSEPH'S WAY (NW-EA)	D11	Traffic Calming	Ramps or traffic calming	18/03/2016	Stage 4	0
149	30630	SHANOWEN ROAD (NW-EA)	D9	Double Yellow Lines	on either side of the entrance to Shanowen Hall Student Residence.	07/04/2016	Stage 4	0
150	30708	WELLMOUNT ROAD (NW-EA)	D11	Pay & Display Parking	on the road N2 junction end.	19/04/2016	Stage 2	0
151	30807	MARLBOROUG H ROAD (NW- EA)	D7	Pay & Display & Permit Parking	on the road.	14/04/2016	Stage 2	0
152	30826	BALBUTCHER LANE (NW-EA)	D11	Pedestrian Crossing	At Baile Na Laochra (Modular homes site)	16/04/2016	Stage 2	0
153	30830	SHANLISS WAY (NW-EA)	D11	Speed Ramps	between the Santry Lane end and the pedestrian entrance to Ballymun Estate.	16/04/2016	Stage 2	0
154	30870	CRANOGUE ROAD (NW-EA)	D11	Yield Sign	at the junction of Crannoge Terrace.	19/04/2016	Stage 5	0
155	30894	EVERTON AVENUE (NW- EA)	D7	Disabled Parking Bay (Residential)	outside No. 8.	25/04/2017	Stage 4	0
156	30950	POPPINTREE CRESCENT (NW-EA)	D11	Traffic Calming	on the road at above location	22/04/2016	Stage 2	0
157	30994	WILLOW PARK AVENUE (NW- EA)	D11	Speed Ramps	on the road.	25/04/2016	Stage 4	0
158	31017	BARRY AVENUE (NW- EA)	D11	School Ahead Sign	on the road	26/04/2016	Stage 2	1
159	31113	ALBERT COLLEGE PARK (NW-EA)	D9	Continuous White Line	or Double Yellow Lines on the two bends.	29/04/2016	Stage 4	2
160	31119	FAUSSAGH AVENUE (NW- EA)	D7	Engineer Query	Request for removal of bus stop from outside 97	28/04/2016	Stage 2	0

161	31157	HAMPSTEAD COURT (NW- EA)	D9	Double Yellow Lines (Extend)	Request for extension of DYL's outside no 42, location is opposite the Community Centre, at entrance to apartments.	05/05/2016	Stage 2	0
162	31200	BALLYGALL ROAD WEST (NW-EA)	D11	Double Yellow Lines (Extend)	at the junction of Ballygall Road West and Main Street Finglas.	09/05/2016	Stage 2	0
163	31201	ABBOTSTOWN ROAD (NW-EA)	D11	Traffic Calming	on the road.	09/05/2016	Stage 2	2
164	31209	WALNUT LAWN (NW-EA)	D9	Double Yellow Lines	opposite No. 11.	17/05/2016	Stage 4	0
165	31210	CABRA ROAD (NW-EA)	D7	Yellow Box (Extend)	at the junction of Cabra Road and Dowth Avenue.	17/05/2016	Stage 2	1
166	31216	BALBUTCHER LANE (NW-EA)	D11	Yellow Box	at the junction of Carton Drive and Balbutcher Lane.	17/05/2016	Stage 2	0
167	31257	RATOATH ROAD (NW-EA)	D7	Bus Stop Marking	at Dublin Bus No. 7027.	06/05/2016	Stage 2	0
168	31364	MAGENTA CRESCENT (NW-EA)	D9	Traffic Calming	traffic calming measures at the entrance	16/05/2016	Stage 2	0
169	31514	SHANOWEN ROAD (NW-EA)	D9	Yellow Box	at the entrance to Shanowen Hall Student Residence	07/04/2016	Stage 5	0
170	31555	CABRA ROAD (NW-EA)	D7	Double Yellow Lines	across entrance to property No. 123	25/05/2016	Stage 4	0
171	31715	SHANOWEN ROAD (NW-EA)	D9	Double Yellow Lines	at junction of Shanowen Avenue.	31/05/2016	Stage 4	0
172	31717	SHANOWEN CRESCENT (NW-EA)	D9	Double Yellow Lines	at the entrance.	31/05/2016	Stage 4	0
173	31760	BALLYGALL PARADE (NW- EA)	D9	Speed Ramps	on above road	03/06/2016	Stage 2	0
174	31910	BALLYMUN ROAD (NW-EA)	D11	Double Yellow Lines	between house number 18 and 20	10/06/2016	Stage 2	0
175	32074	SHANOWEN ROAD (NW-EA)	D9	Double Yellow Lines	at Shanowen Hall Apartments.	20/06/2016	Stage 4	0
176	32108	POPPINTREE CRESCENT (NW-EA)	D11	Traffic Calming	on Poppintree Crescent and Belclare Avenue.	13/06/2016	Stage 2	0
177	32174	CHURCH AVENUE (NW- EA)	D9	Parking Prohibition	at St Mobhi's Church, Church Avenue, Ballymun.	21/06/2016	Stage 2	0
178	32352	DRUMCONDRA ROAD UPPER (NW-EA)	D9	Double Yellow Lines	Outside The Nest Crèche 27 Upper Drumcondra Rd	27/06/2016	Stage 2	0

179	32375	SAINT ITA'S ROAD (NW-EA)	D9	Disabled Parking Bay (Residential)	outside No.14	29/06/2016	Stage 2	0
180	32454	LEIX ROAD (NW-EA)	D7	Engineer Query	Request for engineer to look at putting rush hour restrictions at the above area, and also for engineer to put plans for increased parking into the area for when the LUAS station opens.	04/07/2016	Stage 2	0
181	32455	DOWTH AVENUE (NW- EA)	D7	Parking Prohibition	Request for parking restrictions at above road due to issues for the local residents as a result of illegal parking, and no parking restrictions.	04/07/2016	Stage 2	1
182	32458	DOWTH AVENUE (NW- EA)	D7	Speed Ramps	Request for speed ramps for above road as cars using it as a rat run.	04/07/2016	Stage 2	0
183	32523	MARLBOROUG H ROAD (NW- EA)	D7	Continuous White Line (Rescind)	on Marlborough Road at junction with North Circular Road	05/07/2016	Stage 4	0
184	32555	CREMORE HEIGHTS (NW- EA)	D11	Double Yellow Lines	at 1-29 on the church sie of the road.	19/07/2016	Stage 4	2
185	32668	KEMPTON AVENUE (NW- EA)	D7	Double Yellow Lines	in the estate	12/07/2016	Stage 4	1
186	32696	SHANOWEN ROAD (NW-EA)	D9	Double Yellow Lines	Outside number 190	13/07/2016	Stage 4	0
187	32714	COOLGARIFF ROAD (NW-EA)	D9	No Right Turn	Request to ban a right turn from Coolgariff Rd on to Coolatree Park.	13/07/2016	Stage 2	0
188	32986	PROSPECT SQUARE (NW- EA)	D9	Double Yellow Lines	Committee requests that DYLs be marked around bend of Prospect Sq. and St. Teresa Road, and at garage entrance for No.14 St Teresa Road	28/07/2016	Stage 2	2
189	33054	SWORDS ROAD (NW-EA)	D9	Pedestrian Crossing	at Comet Pub	28/07/2016	Stage 2	0
190	33081	GLASANAON ROAD (NW-EA)	D11	Double Yellow Lines	above road	02/08/2016	Stage 2	0
191	33149	WELLMOUNT ROAD (NW-EA)	D11	Pedestrian Crossing	Request for pedestrian crossing	04/08/2016	Stage 2	0

192	33153	TOLKA COTTAGES (NW-EA)	D11	Disabled Parking Bay (Residential)	opposite property No. 12.	08/08/2016	Stage 2	0
193	33282	SWORDS ROAD (NW-EA)	D9	Pedestrian Crossing	Extra crossing.	16/08/2016	Stage 2	0
194	33309	SWILLY ROAD (NW-EA)	D7	Traffic Calming	residents of above roads would like to see some kind of traffic measure at junction	17/08/2016	Stage 2	0
195	33310	BALBUTCHER LANE (NW-EA)	D11		request for traffic calming measures at corner of above roads	17/08/2016	Stage 2	0
196	33343	CHURCH AVENUE (NW- EA)	D9	Double Yellow Lines	DYLs for Church Avenue, between 11 Church Ave and 2 Ballymun Rd.	18/08/2016	Stage 5	0
197	33459	NAVAN ROAD (NW-EA)	D7	Yellow Box	at bus stop 1660 outbound.	30/08/2016	Stage 2	0
198	33466	MILLBOURNE AVENUE (NW- EA)	D9	Disabled Parking Bay (General)	Request to relocate a general disabled parking bay from outside the library to outside the health centre.	30/08/2016	Stage 2	0
199	33648	KINVARA PARK (NW-EA)	D7	Pay & Display Parking	at the parking area at the shops, Nos. 37-43.	06/09/2016	Stage 2	0
200	33681	MAREWOOD CF (NW-EA)	RESCENT	Speed Cushions	Need higher ramps to slow down cars.	09/09/2016	Stage 2	0
201	33699	GATEWAY MEWS (NW-EA)	D17	Double Yellow Lines	at entrance to the road.	20/09/2016	Stage 4	0
202	33719	GLASANAON ROAD (NW-EA)	D11	School Warden Crossing Box	at the main entrance to Gael Scoil Ui Earcain.	12/09/2016	Stage 2	0
203	33733	MILLMOUNT AVENUE (NW- EA)	D9	Pedestrian Crossing	Request for above at Millmount House on the Fagan's side of the road!	09/09/2016	Stage 2	0
204	33735	GRIFFITH AVENUE (NW- EA)	D9	Pedestrian Crossing	Request for another ped crossing south of the junction of Griffith Avenue and Drumcondra Road Upper.	13/09/2016	Stage 2	0
205	33819	SHANTALLA ROAD (NW-EA)	D9	Pedestrian Crossing	request for pedestrian crossings on the Shantall Road Bridge at the top of the bridge and at the bollards on the Shantalla Road end.	20/09/2016	Stage 2	0

206	33854	BALLYGALL CRESCENT (NW-EA)	D11	Speed Ramps	on above road	20/09/2016	Stage 2	0
207	33881	NAVAN ROAD (NW-EA)	D7	Traffic Calming	and Flashing Speed Signs (from Cabra Cross to Ashtown).	15/09/2016	Stage 2	0
208	33992	NORTH ROAD (NW-EA)	D11	Double Yellow Lines	outside gate of Brookfield court senior citizens	21/09/2016	Stage 2	0
209	34444	SHANOWEN ROAD (NW-EA)	D9	Pedestrian Crossing	Opposite the Garda station	10/10/2016	Stage 2	0
210	34579	SHANOWEN ROAD (NW-EA)	D9	Pedestrian Crossing	at Cocoon Créche, Block F, Milners Square.	17/10/2016	Stage 2	0
211	34582	HAMPSTEAD AVENUE (NW- EA)	D9	Double Yellow Lines	on the road.	17/10/2016	Stage 2	0
212	34645	CLÁRE ROAD (NW-EA)	D9	One-Way System	Request for above roads to be made one-way	19/10/2016	Stage 2	0
213	34787	MELLOWES PARK (NW-EA)	D11	Parking Prohibition	Problem with people parking across house driveways .	28/10/2016	Stage 4	0
214	34794	CABRA ROAD (NW-EA)	D7	Pay & Display & Permit Parking	Parking scheme for Cabra Rd.	02/11/2016	Stage 3	0
215	34817	BOTANIC VILLAS (NW- EA)	D9	Pay & Display & Permit Parking (change of hours)	for extension of hours until midnight and to include Sundays.	02/11/2016	Stage 4	0
216	34829	RATOATH ROAD (NW-EA)	D7	Speed Ramps	on Ratoath Road between Westwood and Dunsink Lane.	15/11/2016	Stage 2	0
217	34888	SAINT DAVID'S TERRACE (NW- EA)	D9	Double Yellow Lines	laneway located off St. David's Terrace, Glasnevin	08/11/2016	Stage 4	0
218	34969	ABBOTSTOWN AVENUE (NW- EA)	D11	Speed Ramps	between 39 and 63 Abbotstown Avenue.	15/11/2016	Stage 4	0
219	34971	DRUMCLIFFE ROAD (NW-EA)	D7	Traffic Calming	on the road.	15/11/2016	Stage 2	0
220	34972	HOLLYBANK ROAD (NW-EA)	D9	Electric Car Bay	at the charger.	15/11/2016	Stage 2	0
221	35013	CRAWFORD AVENUE (NW- EA)	D9	Disabled Parking Bay (Residential)	outside No. 14. Pay and Display and Permit Parking will have to be rescinded.	11/11/2016	Stage 4	0
222	35047	CLARE ROAD (NW-EA)	D9	Stop Sign	Stop signs on above roads. Also Lambay and Rathlin Roads.	01/11/2016	Stage 2	0

223	35067	BANTRY ROAD (NW-EA)	D9	Disabled Parking Bay (Residential)	outside No. 35.	15/11/2016	Stage 2	0
224	35084	BLACKHORSE AVENUE (NW- EA)	D7	Pay & Display & Permit Parking	at Nos. 1 to 21, St. David's Terrace.	15/11/2016	Stage 2	0
225	35305	CARTON TERRACE (NW- EA)	D11	Traffic Calming	speeding traffic on above road.	30/11/2016	Stage 2	0
226	35329	SHANOWEN AVENUE (NW- EA)	D9	Yellow Box (Extend)	Extend DYL past ramp to the vehicular entrance gate of 688 Collins avenue ext	28/11/2016	Stage 2	0
227	35375	KILKIERAN ROAD (NW-EA)	D7	Speed Ramps (Rescind)	change position of speed ramps at Sancta Maria Day Centre.	20/12/2016	Stage 2	0
228	35420	HILLCREST PARK (NW-EA)	D11	One-Way System	on Hillcrest Park.	06/12/2016	Stage 2	0
229	35514	OLD FINGLAS ROAD (NW-EA)	D11	Yellow Box	outside the entrance to St. Mary's Secondary School.	06/12/2016	Stage 2	0
230	35594	MAREWOOD CRESCENT (NW-EA)	D11	Pedestrian Crossing	on the road.	20/12/2016	Stage 2	0
231	35595	DRUMCLIFFE ROAD (NW-EA)	D7	Traffic Calming	to prevent rat-running from Ratoath Road.	20/12/2016	Stage 2	0
232	35598	TOLKA VALLEY ROAD (NW-EA)	D11	Speed Ramps	at the entrance from Ratoath Road.	20/12/2016	Stage 2	0
233	35631	GRIFFITH AVENUE (NW- EA)	D11	School Keep Clear	outside the Educate Together National School, Griffith Avenue Extension.	20/12/2016	Stage 2	0
234	35632	GRIFFITH AVENUE (NW- EA)	D11	Pedestrian Crossing	outside the Educate Together National School, Griffith Avenue Extension.	20/12/2016	Stage 5	0
235	36027	POPPINTREE PARADE (NW- EA)	D11	Disabled Parking Bay (General)	opposite Poppintree Pharmacy.	18/01/2017	Stage 2	0
236	36034	COLLINS AVENUE (NW- EA)	D9	Traffic Island	on Collins Ave West, west of junction with Swords Road	09/01/2017	Stage 2	0
237	36099	GRIFFITH ROAD (NW-EA)	D11	3 Tonne Limit	on the road.	19/01/2017	Stage 4	0

238	36161	GRIFFITH AVENUE (NW- EA)	D9	Double Yellow Lines (Extend)	request to extend existing DYLs 3m west (outside No. 256) See also SR 36160	16/01/2017	Stage 4	1
239	36168	BENEAVIN ROAD (NW-EA)	D11	Double Yellow Lines	from Beneavin College to Beneavin Nursing Home, on both sides of the road.	17/01/2017	Stage 2	0
240	36316	GRIFFITH AVENUE (NW- EA)	D9	Clearway	eastbound between bus stop No. 188 & Swords Road.	02/02/2017	Stage 2	0
241	36378	JOHNSTOWN PARK (NW-EA)	D11	Double Yellow Lines	request for DYLs at junction	24/01/2017	Stage 2	0
242	36394	GALLAUN ROAD (NW-EA)	D11		To investigate an issue with parking on Gallaun Road.	06/02/2017	Stage 2	0
243	36395	DANE ROAD (NW-EA)	D11	Speed Ramps	on the road.	06/02/2017	Stage 2	0
244	36415	CLONMEL ROAD (NW-EA)	D9	Parking Prohibition	around laneway area - shortcut to school	24/01/2017	Stage 2	0
245	36474	SHANLISS ROAD (NW-EA)	D9	Double Yellow Lines	at house No.9	27/01/2017	Stage 2	0
246	36487	THE THATCH ROAD (NW-EA)	D9	Traffic Lights	at the junction of The Thatch Road and Beaumont Road.	27/01/2017	Stage 2	1
247	36501	SHANLISS WAY (NW-EA)	D9	Speed Ramps	Request for additional speed ramps on Shanliss Way and on Shanliss Walk.	21/02/2017	Stage 2	1
248	36503	FARNHAM DRIVE (NW-EA)	D11	3 Tonne Limit	on Farnham Drive from the junction with Wellmount Road to the gates of Erin's isle.	21/02/2017	Stage 2	0
249	36538	THE RISE (NW-EA)	D9	Double Yellow Lines	request for double yellow lines on Griffith Ave to improve visibility for cars exiting The Rise.	30/01/2017	Stage 4	0

250	36626	DALCASSIAN DOWNS (NW- EA)	D11	Double Yellow Lines	on either side of the entrance to No. 2.	08/02/2017	Stage 2	0
251	36692	COLLINS AVENUE EXTENSION (NW-EA)	D9	Yellow Box	markings at the junction.	02/02/2017	Stage 5	0
252	36699	FINGLAS ROAD (NW-EA)	D11	Pedestrian Crossing	at the slip road on the Finglas Road at junction with Ballyboggan Road.	03/02/2017	Stage 2	0
253	36731	SAINT MOBHI ROAD (NW-EA)	D9	Yellow Box	at the junction of St. Mobhi Bobhi Boithirin, outbound lane.	06/02/2017	Stage 4	0
254	36738	SHANDON CRESCENT (NW-EA)	D7	Pay & Display & Permit Parking	on the road.	23/01/2017	Stage 3	0
255	36748	HILLCREST PARK (NW-EA)	D9	Double Yellow Lines	request for double yellow lines	09/02/2017	Stage 2	0
256	36766	BOTANIC AVENUE (NW- EA)	D9	No Right Turn	from Botanic Ave onto Mobhi Road, to alleviate traffic on former	07/02/2017	Stage 2	0
257	36769	RATOATH ROAD (NW-EA)	D7	Yellow Box	yellow box on a roundabout	09/02/2017	Stage 2	0
258	36811	SAINT HELENA'S DRIVE (NW-EA)	D11	Double Yellow Lines	entrance to Merville Court senior citizens complex.	01/03/2017	Stage 2	0
259	36817	CABRA ROAD (NW-EA)	D7	Yellow Box	at entrance to Rosecourt Apartment Complex Cabra Rd.	01/03/2017	Stage 2	2
260	36862	SYCAMORE ROAD (NW-EA)	D11	Pedestrian Crossing	at junction of Sycamore Rd / Mc Kee Road	08/03/2017	Stage 2	0
261	36898	CRANOGUE TERRACE (NW- EA)	D11		Yield /Stop sign at either end of Cranogue Terrace at junction of Cranogue Road and Balbutcher Way.	17/02/2017	Stage 2	0
262	36907	BERRYFIELD ROAD (NW-EA)	D11	Speed Ramps	at the junction of Berryfield Road and Berryfield Drive.	06/03/2017	Stage 2	0
263	36934	POPPINTREE PARK LANE WEST (NW-EA)	D11	Pedestrian Barrier	between Parkview and Holywell.	21/03/2017	Stage 2	0
264	36937	BALLYMUN ROAD (NW-EA)	D11	Yellow Box	at the Axis Centre.	21/03/2017	Stage 2	0
265	36943	NORTH CIRCULAR ROAD (NW-EA)	D7	Pedestrian Crossing	at the entrance to Grangegorman DIT.	21/03/2017	Stage 2	1

		1	1				1	
266	36945	COOLEEN AVENUE (NW- EA)	D9	Traffic Calming	on the road.	21/03/2017	Stage 2	0
267	36947	COOLRUA DRIVE (NW-EA)	D9	Traffic Calming	on the road.	21/03/2017	Stage 2	0
268	36951	CLANCY ROAD (NW-EA)	D11	Traffic Calming	including speed ramps and a road closure.	21/03/2017	Stage 2	0
269	36990	HOME FARM ROAD (NW-EA)	D9	Disabled Parking Bay (Residential)	Outside No. 26.	10/03/2017	Stage 2	0
270	36994	GRIFFITH AVENUE (NW- EA)	D9	Bus Lane	on approach to St Mobhi Road.	13/03/2017	Stage 4	0
271	36995	JAMESTOWN ROAD (NW-EA)	D11	Traffic Calming	request for additional traffic calming on the road.	13/03/2017	Stage 2	0
	37000	COLLINS AVENUE EXTENSION (NW-EA)	D9	Traffic Lights	at the junction of Crestfield Drive at St Aidans CBS.	06/03/2017		0
273	37093	WELLMOUNT ROAD (NW-EA)	D11	Children Crossing Sign	opposite 'The Cabin' Shop, No. 47b.	20/03/2017	Stage 4	0
274	37107	GLENBEIGH ROAD (NW-EA)	D7	Pedestrian Crossing	Some form of traffic calming, preferably pedestrian crossing, at junction of Glenbeigh Road and Old Cabra Road.	28/02/2017	Stage 2	1
275	37172	MC KELVEY AVENUE (NW- EA)	D11	Pedestrian Crossing	at Mc Kelvey Avenue / St. Margaret's Road.	09/03/2017	Stage 2	0
276	37263	DRUMCONDRA ROAD LOWER (NW-EA)	D9	Road Markings	Cycle lane markings Drumcondra Rd Lwr on junction with Hollybank Road	22/03/2017	Stage 4	0
277	37275	SAINT BRIGID'S ROAD LOWER (NW- EA)	D9	Disabled Parking Bay (Rescind Residential)	outside No. 25 and replacement with Pay and Display and Permit Parking.	23/03/2017	Stage 2	0
278	37280	OLDTOWN PARK (NW-EA)	D9	Parking Prohibition	Some form of parking prohibition as residents finding it difficult to enter and exit cul de sac due to nuisance parking.	07/03/2017	Stage 2	0
279	37282	CEDARWOOD AVENUE (NW- EA)	D11	Speed Ramps	Request for ramp between 8- 10 Cedarwood Avenue.	15/03/2017	Stage 4	0
280	37285	BALLYMUN ROAD (NW-EA)	D11	Disabled Parking Bay (General)	Two bays outside Ballymun Library.	23/03/2017	Stage 2	0
	1	_1	l	I	ı		İ	1

281	37318	CABRA ROAD (NW-EA)	D7	Yellow Box	Yellow box on Cabra Road at junction with Charleville Road.	15/03/2017	Stage 2	1
282	37353	CHURCH AVENUE (NW- EA)	D9	Pay & Display & Permit Parking (extension of area)	request for two additional bays instead of DYLs from No. 22 to entrance to All Hollows Lane.	21/02/2017	Stage 2	0
283	37356	BALLYMUN ROAD (NW-EA)	D11	Disabled Parking Bay (General)	Request for additional bays outside the Ballymun Civic Centre.	31/03/2017	Stage 2	0
284	37367	KIPPURE PARK (NW-EA)	D11	Speed Ramps	at the east end between 156- 157.	18/04/2017	Stage 2	0
285	37512	CARTON TERRACE (NW- EA)	D11	Traffic Lights	with Pedestrian Phase at the junction of Carton Terrace and Balbutcher Lane.	05/04/2017	Stage 2	0
286	37554	SWORDS ROAD (NW-EA)	D9	Traffic Lights	at the Swords Road slip road coming out of the Omni Park Shopping Centre.	04/04/2017	Stage 2	0
287	37617	SAINT PAPPIN ROAD (NW-EA)	D11	Double Yellow Lines	at the junction of St Pappin Road and Hillcrest Park.	20/04/2017	Stage 2	0
288	37700	GLENBEIGH ROAD (NW-EA)	D7	Traffic Calming	On Glenbeigh Road at the junction of Blackhorse Avenue.	22/03/2017	Stage 2	0
289	37891	SWORDS ROAD (NW-EA)	D9	Pedestrian Crossing	at the slip road out of Omni on section to McDonalds.	16/05/2017	Stage 2	0
290	37892	GRIFFITH AVENUE (NW- EA)	D11	Speed Ramps	on the section between No. 380 and 560.	16/05/2017	Stage 2	0
291	37898	COLLINS AVENUE (NW- EA)	D9	Pedestrian Crossing	on the slip road from Collins Avenue onto Swords Road.	24/04/2017	Stage 2	0
292	37903	ALBERT COLLEGE PARK (NW-EA)	D9	Continuous White Line	on the road.	08/05/2017	Stage 5	0
293	37905	DINGLE ROAD (NW-EA)	D7	Disabled Parking Bay (Residential)	To determine if Dingle Road is high/low demand in relation to parking occupancy for the provision of a bay outside No. 37.	05/05/2017	Stage 2	0
294	37925	MAIN STREET (NW-EA)	D11	Loading Bay	outside Massey Brothers Funeral Home, No. 1/2.	25/04/2017	Stage 2	0

295	37965	LORCAN ROAD	(NW-EA)	Children Crossing Sign	Q29 for NWAC	16/05/2017	Stage 5	0
296	37981	SEAMUS ENNIS ROAD (NW-EA)	D11	Parking Prohibition	on the west side, outside Ballygall Health Centre.	25/04/2017	Stage 2	0
297	37985	BARRY ROAD (NW-EA)	D11	Bus Stop Signpost	outbound at The Cappagh House	11/05/2017	Stage 2	0
298	38002	BENEAVIN ROAD (NW-EA)	D11	Loading Bay	request for loading bay	12/05/2017	Stage 2	0
299	38025	LARKHILL ROAD (NW-EA)	D9	Traffic Calming	Request for traffic calming measures to be considered on the stretch of road connecting Larkhill Rd.and Swords Rd.	24/04/2017	Stage 4	0
300	38069	RATOATH ROAD (NW-EA)	D7	Children Crossing Sign	Children Crossing Sign outside Marian Primary School for motorists coming off the bridge approaching Ratoath Rd.	02/05/2017	Stage 2	0
301	38071	RATOATH ROAD (NW-EA)	D7	Speed Ramps	Additional speed ramp when you come off the bridge Ratoath Rd, outside Marian Primary School	02/05/2017	Stage 2	0
302	38085	SHANLISS AVENUE (NW- EA)	D9	Traffic Calming	Request for traffic calming measures on this road, cars frequently speeding.	02/05/2017	Stage 2	0
303	38111	IVERAGH ROAD (NW-EA)	D9	Traffic Lights	at the junction of Iveragh Road and Swords Road.	03/05/2017	Stage 2	0
304	38176	KILDONAN AVENUE (NW- EA)	D11	Speed Ramps	request for ramps on Kildonan Avenue.	05/05/2017	Stage 4	0
305	38205	CARDIFFSBRID GE ROAD (NW- EA)	D11	Speed Ramps	request for speed ramps	05/05/2017	Stage 2	0
306	38248	SHANTALLA ROAD (NW-EA)	D9	Traffic Lights	Requests traffic lights as alternative to the existing roundabout, roundabout not effective	08/05/2017	Stage 2	0
307	38334	THE THATCH ROAD (NW-EA)	D9	No Right Turn	from Beaumont onto The Thatch Rd (being used as 'rat run').	11/05/2017	Stage 2	0
308	38377	SAINT PETERS ROAD (NW-EA)	D7	Disabled Parking Bay (General)	near the junction of Cabra Road.	24/05/2017	Stage 2	0
309	38387	FINGLAS ROAD (NW-EA)	D11	Pedestrian Crossing	at the junction of Old Finglas Road.	15/05/2017	Stage 2	0

310	38441	SHANDON DARK (NIM EA)	D7	Pay &	Introduction of a Scheme on	19/05/2017	Stage 3	0
		PARK (NW-EA)		Display & Permit Parking	the road.			
311	38474	SHANTALLA ROAD (NW-EA)	D9	No Right Turn	reinstatement of 'no right turn' from Shantalla Road onto Ellenfield Road.	08/05/2017	Stage 4	0
312	38512	GLASNEVIN AVENUE (NW- EA)	D11	Bus Cage Marking	DB stop 139	06/06/2017	Stage 4	0
313	38514	SHANDON DRIVE (NW-EA)	D7	Pay & Display & Permit Parking	Introduction of a Scheme on the road.	10/05/2017	Stage 3	0
314	38653	CAPPAGH ROAD (NW-EA)	D11	Right Turn Filter Light	Request for right turn filter from Ratoath Road onto Cappagh Road	02/06/2017	Stage 2	0
315	38722	GLASNEVIN WOODS (NW- EA)	D11	Speed Ramps	at the junction of Glasnevin Woods and Ballyboggan Road.	12/06/2017	Stage 4	0
316	38747	KINVARA AVENUE (NW- EA)	D7	Double Yellow Lines	Request for DYLs narrow stretch between 5 & 7	14/06/2017	Stage 4	0
317	38764	CEDARWOOD GROVE (NW- EA)	D11	Children Crossing Sign	Request for children crossing sign	15/06/2017	Stage 4	0
318	38793	SHANRATH ROAD (NW-EA)	D9	Disabled Parking Bay (Residential)	outside No. 51.	19/06/2017	Stage 2	0
319	38798	GLENAAN ROAD (NW-EA)	D9	Double Yellow Lines	Certain sections near school	07/06/2017	Stage 2	0
320	38816	CONNAUGHT PARADE (NW- EA)	D7	Pay & Display & Permit Parking	Introduction of a Parking Scheme on the road.	19/06/2017	Stage 2	0
321	38835	ABBOTSTOWN AVENUE (NW- EA)	D11	Traffic Calming	further traffic calming measures	06/06/2017	Stage 4	0
322	38932	NORTH ROAD (NW-EA)	D11	3.5 Tonne Limit	on the old North Road	14/06/2017	Stage 4	0
323	38985	SAINT HELENA'S ROAD (NW-EA)	D11	School Warden	to review the position of the School Warden on St. Helena's Road at the top of the lane.	31/05/2017	Stage 2	0
324	38987	SAINT HELENA'S ROAD (NW-EA)	D11	Roundabout	at the junction of St. Helena's Road and Farnham Drive	31/05/2017	Stage 2	0
325	39272	SAINT PAPPIN ROAD (NW-EA)	D11	Disabled Parking Bay (General)	By the shops on St. Pippins Road (near pharmacy)	30/06/2017	Stage 2	0

320	39308	ANNAMOE PARADE (NW- EA)	D7		Extend the dyl's for the full 5 metres along the bend at the junction of Annamoe Parade and NCR or rescind existing dyl's.	26/06/2017	Stage 2	0
327	39313	SEAMUS ENNIS ROAD (NW-EA)	D11	Right Turn Filter Light	At the junction of McKee Avenue/Jamestown Road	28/06/2017	Stage 2	0
328	39321	GROVE PARK AVENUE (NW- EA)	D11	Speed Ramps		29/06/2017	Stage 2	0
329	39381	CRESTFIELD ROAD (NW-EA)	D9	Single Yellow Line	along north end of the green and rescindment of double yellow line.	04/07/2017	Stage 2	0
330	39387	WILLOW PARK GROVE (NW- EA)	D11	Children Crossing Sign	on the road.	04/07/2017	Stage 2	0
331	39420	DRUMCONDRA ROAD LOWER (NW-EA)	D9	Loading Bay	outside No. 144, next to AIB.	07/07/2017	Stage 2	0
332	39471	FINGLAS PARK (NW-EA)	D11	Children Crossing Sign	on the road.	06/07/2017	Stage 2	0
333	39607	GRIFFITH ROAD (NW-EA)	D11	Parking Prohibition	DYL's or other - at both entrances to inlet road at Nos. 82-96A.	14/07/2017	Stage 2	0
334	39619	FAIRWAYS GREEN (NW- EA)	D11	Double Yellov	v Lines	07/07/2017	Stage 2	0
335	39652	BANNOW ROAD (NW-EA)	D7	Loading Bay	outside no 280.	17/07/2017	Stage 2	0
336	39655	CLAREMONT COURT (NW- EA)	D11	Double Yellow Lines	at entrance to estate.	17/07/2017	Stage 2	1
337	39659	FAUSSAGH AVENUE (NW- EA)	D7	Disabled Parking Bay (General)	outside set of shops where spar is located	18/07/2017	Stage 2	0
338	6328	RIVER ROAD (NW-EA)	D15	Speed Ramps	additional Ramp around the corner from Pelletstown Manor.	25/02/2013	Stage 3	7
339	6358	SHANGAN ROAD (NW-EA)	D11	Traffic Lights	At junction of Balbutcher Lane and Balcurris Road	04/03/2013	Stage 4	4
340	6375	BALBUTCHER LANE (NW-EA)	D11	Traffic Lights	at junction of Sillogue Road.	28/02/2013	Stage 5	0
341	6706	BALCURRIS ROAD (NW-EA)	D11	Pedestrian Refuge Island	At pedestrian lights at rear of Ballymun Shopping Centre facing Plunkett Tower	27/03/2013	Stage 5	0

342	7855	CARRIG ROAD (NW-EA)			between Knowth & Druid Court.	26/06/2013	Stage 5	1
343	8263	IONA ROAD (NW-EA)	D9		Request for traffic island or build out at the junction of Crawford Avenue.	08/08/2013	Stage 5	1
344		COULTRY DRIVE (NW-EA)		Speed Ramps	close to No. 27.	07/10/2013	Stage 5	2
345		BALBUTCHER LANE (NW-EA)	D11	Traffic Calming	at its junction with Carton Terrace/Carton Drive.	02/12/2013	Stage 5	0
346		CRAWFORD AVENUE (NW- EA)	D9	Buildout	near the junction of Iona Road.	06/12/2013	Stage 5	0



The Chairman and Members of North West Area Committee.

Meeting: 19th September 2017

Item No: 15

2	Page 77										
						North West Sep Agenda 19/09/17 (TAG Date: 22/08/17)					
Item	Ref	Request	Road	Post- code	Topic	Request Description	Request by	TAG Result	TAG Comments	Sec	Date Rec'd

2	38835	Traffic Conditions	ABBOTSTOWN AVENUE (NW- EA)	D11	Traffic Calming	further traffic calming measures	cllr McAuliffe	Not Recommended	Abbotstown Avenue is currently traffic calmed by 6 No. ramps. Installation of additional ramps on this road will only encourage harsh braking and consequent heavy acceleration in between ramps along the road. There is on street parking which narrows the carriageway and effectively acts as traffic calming and reduces forward visibility.	0	06/06/2017
3	37285	Parking Prohibitions	BALLYMUN ROAD (NW-EA)	D11	Disabled Parking Bay (General)	Two bays outside Ballymun Library.	resident	Recommended	Recommend to install 2 Disabled Parking Bays outside Ballymun Library On Ballymun Road. Starting from a point 19m (approx) south of Public Lamp Standard 2 (At northern end of existing unofficial Disabled Parking Bay's buffer zone) extending for 13m south. This measurement will include the insitu unofficial disabled parking bay and buffer zone of (1.2m) in between and the new disabled parking bay, which may have to be repainted with official road markings.	0	23/03/2017
4	35067 D	Parking Prohibitions	BANTRY ROAD (NW-EA)	D9	Disabled Parking Bay (Residential)	outside No. 35.	resident	Recommended	Install Disabled Parking Bay on the western side of Bantry Road. Starting from a point 6.4m south of Public Lamp Standard 7 extending south for 5.8m with an additional 2m buffer zone to the south.	0	15/11/2016
5.0	2 9062	Parking Prohibitions	BOTANIC AVENUE (NW- EA)	D9	Disabled Parking Bay (Rescind Residential)	outside No. 88 and replace with Pay and Display and Permit Parking.	resident	Recommended	Rescind Disabled Parking bay on the South side of Botanic Avenue outside house no.88 and replace with Pay & Display & Permit Parking	0	20/01/2016

6	18851	Traffic Signs	CABRA DRIVE (NW-EA)	D7	No Parking	request for No Parking/Double Yellow Lines on the north west corner of the entrance road to Cabra Drive from the Old Cabra Road	resident	Not Recommended	It is not recommended to reintroduce the no parking sign at this location. Under The Road Traffic (Traffic & Parking) Regulations, Section 36 paragraph(2) k, it is illegal to park "in a manner in which it will interfere with the normal flow of traffic or which obstructs or endangers other traffic;" Rules of the Road Part 4: "When parking a vehicle you must ensure that:- It does not inconvenience, obstruct or endanger other traffic e.g. double parking"	0	24/06/2015
1 0 0	Page 70										

7	31555	Traffic Conditions	CABRA ROAD (NW-EA)	D7	Double Yellow Lines	across entrance to property No. 123	resident	Not Recommended	It is not recommended to install parking restrictions, such as placing double yellow lines across driveways, where restrictions are already covered under the law. Under The Road Traffic (Traffic & Parking) Regulations, Section 36 paragraph(2) g; "A vehicle shall not be parked in any place, position or manner that will result in the vehicle obstructing an entrance or an exit for vehicles to or from a premises, save with the consent of the occupier of such premises;" Infringements should be reported to Dublin Street Parking Services tel no. 01 6022500 or the Gardaí as they occur.	0	25/05/2016
8	37282	Traffic Conditions	CEDARWOOD AVENUE (NW- EA)	D11	Speed Ramps	Request for ramp between 8-10 Cedarwood Avenue.	cllr McAuliffe	Not Recommended	Following a recent speed survey it was noted that the 85th percentile average speed on Cedarwood Avenue was less than the 50kph limit, in addition to this the traffic volume on the road was less than 60 vehicles per hour. Due to this, Cedarwood Avenue does not meet the criteria for ramps.	0	15/03/2017
σ , α <u>θ</u> ο οσ	32555 D	Parking Prohibitions	CREMORE HEIGHTS (NW- EA)	D11	Double Yellow Lines	at 1-29 on the church sie of the road.	cllr Carney- Boud	Not Recommended	From inspection it was noted that there was no adverse issues to traffic flow and there is sufficient carriageway width for vehicles to pass. It is not recommended to install any additional parking prohibitions at this moment.	2	19/07/2016
10	18831	Traffic Signs	DRUMCONDRA ROAD LOWER (NW-EA)	D9	Stop Sign	and rescindment of 'Yield' Sign on the cycle lane at the entrance to the Archbishop's House.	resident	Not Recommended	It is not recommended to install additional signage or road markings as a yield sign and marking are currently in place, further signage would only lead to a proliferation of signage. the onus is on both cyclists and motorists to uphold health and safety. According to the ""National Cycle Manual"" - ""The cyclist passing the gate, as with pedestrians, always has priority over access or egress traffic	0	22/06/2015
11	16889	Traffic Signals	DRUMCONDRA ROAD UPPER (NW-EA)	D9	No Right Turn	from Millmount Avenue onto Drumcondra Road.	resident	Not Recommended	Dublin City Council are introducing a pilot scheme which will prevent rat running and reduce overall traffic from Millmount/Millbourne Avenue through to Walsh/Ferguson Road. Details of which can be found on:http://www.dublincity.ie/drumcondratraffic. No further changes recommended in advance of this scheme.	0	24/02/2015

12	32352	Parking Prohibitions	DRUMCONDRA ROAD UPPER (NW-EA)	D9	Double Yellow Lines	Outside The Nest Creche 27 Upper Drumcondra Rd	resident	Not Recommended	It is not recommended to install parking restrictions, such as placing double yellow lines across driveways, where restrictions are already covered under the law. Under The Road Traffic (Traffic & Parking) Regulations, Section 36 paragraph(2) g; "A vehicle shall not be parked in any place, position or manner that will result in the vehicle obstructing an entrance or an exit for vehicles to or from a premises, save with the consent of the occupier of such premises;" If double yellow lines are laid to reinforce the above prohibition this may lead to misinterpretation that loading is generally permitted. Infringements should be reported to Dublin Street Parking Services tel no. 01 6022500 or the Gardaí as they occur.	0	27/06/2016
13	29372	Parking Prohibitions	DUNARD ROAD (NW-EA)	D7	Double Yellow Lines	DYLs for Dunard Rd, close to Tescos, on the corners heading into the cul-de-sac at Nos. 78 & 50.	resident	Not Recommended	It is Dublin City Council's current policy not to install double yellow lines on the corners of junctions; Under The Roads Traffic Act (Traffic & Parking) Regulations, Section 36 (c) a vehicle shall not be parked on a public road within 5 metres of a road junction. Section 36 (2) Road Traffic Act a vehicle shall not be parked - (i) on a foot way, a grass margin or a median strip. Illegal parking should be reported to the Gardai or Dublin Street Parking Services, for enforcement under the law.	0	04/02/2016
14	30894	Parking Prohibitions	EVERTON AVENUE (NW- EA)	D7	Disabled Parking Bay (Residential)	outside No. 8.	resident	Recommended	Install disabled bay outside no.8 (from the common boundary of no.8/9 and the common boundary between no. 7/8)	0	25/04/2017

15	36503	Traffic Signs	FARNHAM DRIVE (NW-EA)	D11	3 Tonne Limit	on Farnham Drive from the junction with Wellmount Road to the gates of Erin's isle.	cllr McAuliffe	Recommended	Following investigation it is recommended to install 3.5 Tonne ban on Farnham Drive. An "RUS 015 3.5 Ton" sign is to be provided on Farnham Drive at the junctions with Wellmount Road and St Helena's Road	0	21/02/2017
16	20963	Traffic Conditions	FERGUSON ROAD (NW-EA)	D9	Speed Ramps (Rescind)	on the road.	resident	Not Recommended	It is not recommended to remove any ramps on this road as it will only lead to increased speeds along the road. Dublin City Council have introduced a pilot traffic calming scheme which prevents access to Ferguson & Walsh Roads from Millmount & Millbourne Avenue an vice versa, for vehicles (except cyclists) to eliminate rat running and the overall volume of traffic on the road. This scheme is now in place, and will be in place for 9 months and will be monitored. A decision will be made based on criteria which is available onhttp://www.dublincity.ie/drumcondratraffic	0	20/10/2015
17	28370 0 0 0 0 0 0 0 0	Traffic Signs	GALLAUN ROAD (NW-EA)	D11	Stop Sign	Stop/Yield sign at the back of Poppintree Sports Complex and Gallaun Road.	cllr Carney- Boud	Not Recommended	Under the Road traffic Act, traffic on a road ending at a T junction must give way to traffic from either direction on the other road. A stop sign is not necessary at the Gallaun Road, Druid Court junction where normal rules of the road apply. Such signs are only provided on approaches to major junctions, otherwise this would lead to a proliferation of signs throughout residential estates.	0	15/12/2015
18	33699	Parking Prohibitions	GATEWAY MEWS (NW- EA)	D17	Double Yellow Lines	at entrance to the road.	clir Connaghan	Not Recommended	It is Dublin City Council's current policy not to install double yellow lines on the corners of junctions; Under The Roads Traffic Act (Traffic & Parking) Regulations, Section 36 (c) a vehicle shall not be parked on a public road within 5 metres of a road junction. Section 36 (2) Road Traffic Act a vehicle shall not be parked - (i) on a foot way, a grass margin or a median strip.	0	20/09/2016

19	38722	Traffic Conditions	GLASNEVIN WOODS (NW- EA)	D11	Speed Ramps	at the junction of Glasnevin Woods and Ballyboggan Road.	cllr McAdam	Not Recommended	Glasnevin Woods does not meet the criteria for ramps as the road must be a straight run of 200m and traffic volumes should exceed 60 vehicles per hour. In addition, a ramp is located approximately 15m east, and another ramp is located 50m west of this junction on Ballyboggan Road. Installation of additional ramps on Ballyboggan Road will only encourage harsh braking and consequent heavy acceleration in between on approach to the junction.	0	12/06/2017
20	36161 Dage	Parking Prohibitions	GRIFFITH AVENUE (NW- EA)	D9	Double Yellow Lines (Extend)	request to extend existing DYLs 3m west (outside No. 256) See also SR 36160	resident	Not Recommended	It is not recommended to install parking restrictions, such as placing double yellow lines across driveways, where restrictions are already covered under the law. Under The Road Traffic (Traffic & Parking) Regulations, Section 36 paragraph(2) g; "A vehicle shall not be parked in any place, position or manner that will result in the vehicle obstructing an entrance or an exit for vehicles to or from a premises, save with the consent of the occupier of such premises;" Infringements should be reported to Dublin Street Parking Services tel no. 01 6022500 or the Gardaí as they occur.	1	16/01/2017
21 8	გ 36099	Traffic Signs	GRIFFITH ROAD (NW-EA)	D11	3 Tonne Limit	on the road.	resident	Not Recommended	It is not recommended to install a 3 Tonne Limit on Griffith Road as there already is a 3 Tonne Limit on Griffith Road at the junction with Glasanaon Road, and adding additional signage to this road would only lead to a proliferation of signs.	0	19/01/2017
22	28154	Parking Prohibitions	HOME FARM ROAD (NW-EA)	D9	Disabled Parking Bay (General)	outside Homepharm Pharmacy, No. 45a.	resident	Recommended	From inspection there is available spaces for loading and unloading for commercial vehicles close to the premises, a loading bay is therefore not recommended. A disabled parking bay is recommended. Install a general disabled parking bay with associated line markings on the northern side of Home Farm Road starting from a point 9m west of Public Lamp Standard 7 extending eastwards for 7.8m (2m buffer zone included)	3	24/11/2015

23	32668	Parking Prohibitions	KEMPTON AVENUE (NW- EA)	D7	Double Yellow Lines	in the estate	deputy Chambers	Not Recommended	It is not recommended to install double yellow lines on the right hand side of at the entrance to Kempton Avenue. Parked cars on the right up to the first house offer traffic calming by narrowing the carriageway, and installing DYL's will only lead to parking further within the estate. In addition to this, double yellow lines have recently been installed at the entrance to Kempton Green to increase flow and visibility. Double yellow lines are currently in place around the sharp left corner of Kempton Avenue on both sides which help keep traffic flow and visibility clear. No further double yellow lines are recommended.	1	12/07/2016
24	39236 D	Parking Prohibitions	KEMPTON GREEN (NW- EA)	D7	Double Yellow Lines	Double yellow lines at Kempton Green	resident	Recommended	Install double yellow lines on the north side of Kempton Avenue starting from Public Lamp Standard No. 3 extending north east and around the corner for 31m to meet Public Lamp Standard No. 1 on Kempton Green On the east side of Kempton Green starting from a point directly across from Public Lamp Standard No. 1 install double yellow lines extending in a south east direction and around the corner for 14m	0	
25	38176 2	Traffic Conditions	KILDONAN AVENUE (NW- EA)	D11	Speed Ramps	request for ramps on Kildonan Avenue.	cllr McAuliffe	Not Recommended	Following a recent speed survey on Kildonan Avenue it was noted that the 85th percentile average speed was 39kph and traffic flow was less that 60 vehicles per hour. Kildonan Avenue therefore does not meet the requirement for speed ramps.	0	05/05/2017
26	38747	Parking Prohibitions	KINVARA AVENUE (NW- EA)	D7	Double Yellow Lines	Request for DYLs narrow stretch between 5 & 7	resident	Not Recommended	It is not recommended to install parking restrictions, such as placing double yellow lines across driveways, where restrictions are already covered under the law. Under The Road Traffic (Traffic & Parking) Regulations, Section 36 paragraph(2) g; "A vehicle shall not be parked in any place, position or manner that will result in the vehicle obstructing an entrance or an exit for vehicles to or from a premises, save with the consent of the occupier of such premises;" Infringements should be reported to Dublin Street Parking Services tel no. 01 6022500 or the Gardaí as they occur.	0	14/06/2017

27	37443	Admin	KINVARA PARK (NW-EA)	D7	Engineer Query	request for signage	resident	Recommended	Recommend a School Ahead Sign (W141) on Kinvara Park at the junction with Kinvara Avenue.	0	04/04/2017
28	39471	Traffic Signs	MCKEE ROAD (NW-EA)	D11	Children Crossing Sign	on the road.	deputy Rock	Recommended	Recommend Children Crossing Signs on approach to Mckee Road in order to warn motorists when approaching Finglas Park. Recommend Children Crossing Signs (W142) on McKee Road at the junctions with Clune Road & Sycamore Road.	0	06/07/2017
29	38932	Traffic Signs	NORTH ROAD (NW-EA)	D11	3.5 Tonne Limit	on the old North Road	cllr McAuliffe	Not Recommended	It is not recommended to install a 3.5 tonne ban as this road is clearly defined as a culde-sac with Signs F350 placed at the entrance to this road.	0	14/06/2017
30	19184	Traffic Conditions	PLUNKETT ROAD (NW-EA)	D11	Speed Ramps	Speed ramps requested for Plunkett Road	resident	Not Recommended	Plunkett Road does not meet the required criteria for additional speed ramps. There must be an unbroken straight run of 200m. As per the Traffic Management Guidelines it is poor design to have traffic calming features that are spaced too close as it encourages harsh braking and consequent heavy acceleration in between.	0	16/07/2015
31 2	ປ27825 ນີ້ ວິດ ກ	Parking Prohibitions	RIVER ROAD (NW-EA)	D15	Double Yellow Lines	on the bend.	resident	Not Recommended	From inspection, these double yellow lines are in place. No further action required	1	12/11/2015
32	30366	Traffic Conditions	SAINT JOSEPH'S WAY (NW-EA)	D11	Traffic Calming	Ramps or traffic calming	cllr Reilly	Not Recommended	Saint Josephs Way does not meet the criteria for speed ramps as it is not a straight run of 200m and the traffic volumes do not exceed 60 vehicles per hour.	0	18/03/2016
33	36731	Traffic Conditions	SAINT MOBHI ROAD (NW-EA)	D9	Yellow Box	at the junction of St. Mobhi Bobhi Boithirin.	deputy Rock	Recommended	Install a yellow box on the western side only of St. Mobhi Road, at the junction with St. Mobhi Boithirin. Starting from a point 10.6m	0	06/02/2017

34	38474	Traffic Signs	SHANTALLA ROAD (NW-EA)	D9	No Right Turn	reinstatement of 'no right turn' from Shantalla Road onto Ellenfield Road.	cllr McAuliffe	Recommended	From site inspection it was noted that the right turn ban from Shantalla Road to Ellenfield Road is in place. Stat be created for the two signs that are currently in place: No right turn ban from Shantalla Road onto Ellenfield Road between the hours of 7am-10am Monday to Saturday.	0	08/05/2017
35	31209	Parking Prohibitions	WALNUT LAWN (NW-EA)	D9	Double Yellow Lines	opposite No. 11.	cllr Sammon	Not Recommended	From site inspection it was noted that the road is 7.5m in width and there is sufficient room for cars to enter and exit the property when cars are parked opposite. The parked cars on Walnut Lawn offers traffic calming by physically narrowing the carriageway and reducing drivers forward visibility.	0	17/05/2016
36	16726	Traffic Conditions	WALSH ROAD (NW-EA)	D9	Traffic Calming	request for additional traffic calming.	deputy O' Sullivan	Not Recommended	Dublin City Council have introduced a pilot traffic calming scheme which prevents access to Ferguson & Walsh Roads from Millmount & Millbourne Avenue an vice versa, for vehicles (except cyclists) to eliminate rat running. This scheme is now in place, and will be in place for 9 months and will be montiored. A decision will be made based on criteria which is available onhttp://www.dublincity.ie/drumcondratraffic All other information on this scheme is also available at this web address.	5	16/02/2015
37	19835	Traffic Conditions	WALSH ROAD (NW-EA)	D9	Cul-De-Sac	Request for northern ends of above roads to be blocked off (cul de sacs to be put in place).	resident	Recommended	Dublin City Council have introduced a pilot traffic calming scheme which prevents access to Ferguson & Walsh Roads from Millmount & Millbourne Avenue an vice versa, for vehicles (except cyclists) to eliminate rat running and the overall volume of traffic on the road. This scheme is now in place, and will be in place for 9 months and will be monitored. A decision will be made based on criteria which is available onhttp://www.dublincity.ie/drumcondratraffic All other information on this scheme is also available at this web address.	0	26/08/2015

סַ	
ag	
Э́е	
∞	
7	

38	3 30230		WELLMOUNT ROAD (NW-EA)	D11	Double Yellow Lines	across from St Michael's School	resident	Not Recommended	It is not recommended to install parking restrictions, such as placing double yellow lines across driveways, where restrictions are already covered under the law. Under The Road Traffic (Traffic & Parking) Regulations, Section 36 paragraph(2) g; "A vehicle shall not be parked in any place, position or manner that will result in the vehicle obstructing an entrance or an exit for vehicles to or from a premises, save with the consent of the occupier of such premises;" Infringements should be reported to Dublin Street Parking Services tel no. 01 6022500 or the Gardaí as they occur.	0	
----	---------	--	---------------------------	-----	------------------------	---------------------------------------	----------	--------------------	--	---	--



The Chairman and Members of North West Area Committee.

Meeting: 19th September 2017

Item No: 18

Ballymun Area Office Report

- 1. Community Update
- 2. Housing/Estate Management
- 3. Ballymun Economic Development/Town Civic Alliance
- 4. Safer Ballymun/Drumcondra Glasnevin

1. Community Update

General Community

Community team members attended the following meetings: Axis Events Meetings, Nigerian Carnival Group, Sillogue Neighbourhood Centre, Otherworld Festival Meetings, Network Fun Day Meetings, Poppintree Community Centre, DNWAP, and meetings with Sports Development Officers.

Social Inclusion

Older Persons

Community team members linked with the following groups:

Active Living, Age Friendly Group, BADIG, Age Friendly Alliance.

Ladies Groups

Community Team members provided ongoing support to Sillogue Ladies Group and the Sillogue Neighbourhood Centre.

Men's Sheds

Continued meetings took place with the Men's Shed and the Irish Men's Shed Association.

Mental Health

A team member attended the FACT Autism Group's family day out.

Environmental

The Community Team along with members of the Public Domain Team worked extensively with local residents to support this years' Pride of Place Entry for the North West Area. The residents and environmental upgrades in Doon Court, Graigue Court and Knowth Court and surrounding areas are continuing to organise and attend meetings with the groups as they work on their presentation for the competition. The Pride of Place judging took place on the 29th August in the Council Chambers, Ballymun Civic Offices. The group put a big emphasis on the importance of passing down their environmental and community skills to the next generation. This was a great success and was attended by approximately 80 local community and organisation members. The Judges were very impressed with the strong and enduring sense of community spirit displayed by the group and the area in general.

Ongoing meetings took place with Public Domain Staff also in relation to local environmental initiatives and distribution of planters, blue bags, brushes etc. The Community Team continued to work with environmental groups on various planting projects. To date, over 50 community groups have received support and plants from the section.

The third and fourth Greening of the Area Workshops (GAP, DCC, local residents, Poppintree Youth Project) took place in Doon Court and Shangan Green. Continued meetings took place for the City Neighbourhood Awards Ceremony which took place in Ballymun Civic Office on Thursday the 7th September at 7pm.

Events

The team members continued to roll out the new plan for Otherworld Festival 2017 along with staff from Axis, Youthreach, BRYR, Aisling, PYP and others. A number of new community group members have become involved and are working on a number of initiatives including a new revamped 'Zombie Walk Parade' and an even bigger space designed by community groups for the Plaza on Halloween Night.

The Community Team members attended several organising meetings and took a very active part in the Family Fun Day organised by the Ballymun Network for Assisting Young

People and Children which took place on Friday the 25th August at the Balbutcher Lane site beside BRYR. This event was a fantastic success, with over 1200 people in attendance, it is a great example of how well things can work when all major organisations get involved.

2. Housing/Estate Management Updates

July 310	August
310	040
	212
1	0
9	9
13	11
1	8
287	303
0	6
	13 1 287

Ballymun Lettings January – August 2017

Total Lettings	7	70
Sub Total	51	19
Band 3	8	11
Band 2	13	4
Regen		
Homeless	22	
Medical	2	2
Surrendering Larger		1
Travellers	1	
Welfare	5	1
Band 1 Priority		
Allocation Category	Housing List	Transfer List

Estate Management January - August

No of Anti social complaints per 1997 act Drug Related	39
No of Anti social complaints per 1997 act Not Drug Related	149
No of other Complaints	
Total Complaints	189
No of Anti Social Interviews per 1997 act	42
No of Other Interviews	27
Total Interviews	69
No Requests for mediation	
No of Complaints referred to central unit for Action	
No of Section 20 Evictions	
No of excluding Orders applied for by Tenant	
No of Excluding orders applied for by DCC	
No of surrender of Tenancies due to Anti Social Behaviour	
No of Tenancy Warnings sent to Central Unit	
No of Court Orders Granted	
No of Appeals / Judicial Reviews Challenges	
No of Warrants executed (Evictions)	

Ballymun Voids

Address	Number	Туре	
Forestwood Ave	62	2 Bed	Under Repair
Carton Way	12	1 Bed	Under Repair
Coultry Ave	67	3 Bed	Under Repair
Carton Terrace	6	2 Bed	Under Repair
Coultry Terrace	18	2 Bed	Under Repair
Forestwood Ave	69	3 Bed	Under Repair
Whiteacre Place	34	1 Bed	Under Repair
Woodhazel Close	12	1 Bed	Under Repair
Balcurris Park West	8	1 Bed	Under Repair
Carton Road	10		Under Repair
Gateway Gardens	11	3 Bed	Under Repair
Dolmen Way	13	2 Bed	Under Repair
Whiteacre Close	16	3 Bed	Under Repair
Carton Road	2	3 Bed	Under Repair
Senior Citizens			
Hampstead Court	15	OPU	Under Repair
Burren Court	22, 24, 26, ,40,12	OPU	Under Repair
Botanic Avenue	139, 147,115,119	OPU	Under Repair
Sandyhill Gdns	20f	OPU	Under Repair
Pyrite Refurb			

Sandyhill Terrace	5	2 Bed
Doon Court	8	3 Bed
Owensilla	53	3 Bed
Carton Close	4	2 Bed
Ballygall Crescent	36	3 Bed
Belclare Ave	10	3 Bed
Druid Court	45	3 Bed
Carton Way	4	1 Bed
Pyrite Long Term		
Carton Court	12	2 Bed
Carton Court	1	3 Bed
Carton Court	5	2 Bed
Owensilla	3	4 Bed

Pyrite

The last phase of remedial works has started in the Carton Estate. To date 52 families have moved out of their home to allow for pyrite remedial works. There are two houses remaining on Carton Terrace that require pyrite remedial works. This work is due to start on 18th of September. There are four houses that require remedial pyrite works in Owensilla, work is due to start at the end of September. Ballymun will be free of all identified pyrite properties by Christmas of this year.

Consultation for Super Depot

Dublin City Council has scheduled a follow up information meeting for the residents of Carton in the Poppintree Community Centre and the residents of St Margaret's halting site in the Community Room in St Margaret's, on the proposed Super Depot for the site to the front of Carton Way and IKEA. The meetings are due to take place on Tuesday 19th of September.

Druid Court

Dublin City Council held an open meeting to discuss blocking the arch at Druid Court (61-72) following a number of anti social complaints. It was the opinion of the residents that attended the meeting that blocking the arch was not going to solve the issues. It was suggested that Dublin City Council block the court off in the middle. A follow up meeting to discuss this further was held on Wednesday 13th of September.

Estate Enhancement

Bollards are to be reinstated in Sandyhill Gardens at the request of the residents. Kissing gates that were installed in Marewood Crescent are to be modified to be more effective as discussed with the residents living in the Crescent.

Anti Social Behaviour

There has been an increase in the level of crime in the west area in Ballymun. Not all issues have been reported formally as there is a real fear for people's safety. Dublin City Council continues to work with the Gardaí in relation to these matters. The Safer Ballymun meeting took place on the 12th of September at 7pm in the Council Chambers.

3. Ballymun Economic Development/Town Civic Alliance

Economic Strategy

An economic sub-committee meeting took place on Thursday 31st August 2017 (details below).

Stimulating Economic Activity

Start-Up Ballymun

Planning for the next event has commenced and the date has been set for Thursday 16th November. The theme for this event is set around growing your business online. An added feature for this event will be the availability of specialists providing on-site audits on your online business profile. We will have the usual range of early stage businesses sharing their story as well one to one mentoring.

All the latest news and updates can be found on Facebook: Startup Ballymun and twitter: @startupballymun

Ballymun4Business (B4b)

The B4b Steering Committee meets on a regular basis and has lined up a number of networking events for 2017. A number of the B4b members helped out with a clean-up of Poppintree Park after the park run on 18th August. B4b also donated a 'Buddy Bench' to the Andy Morgan Foundation which is now located in the park.

Ballymun has entered the BOI Enterprising Towns Awards and a Steering Committee has been set up by B4b to facilitate our bid. Planning is well under way. Local comedian and actor Eric Lalor has been brought on board to MC the judge's visit. The judge's visit will take site visits to key initiatives and businesses in Ballymun such as The Rediscovery Centre, Innovation Hub, Musgrave Market Place and Axis. We will encapsulate all the great community work through a number of short videos featuring people, who live, work and study here in Ballymun. The judge's visit has been confirmed for Tuesday 3rd October.

Title	Venue	Date
For ALL members Social Media	Council	Completed
for Business	Chamber	
Online Trading Vouchers	Members	Completed
information session	Room	
Be Inspired – Key-note speaker:	Musgrave	New date
The Happy Pear		to be re-
		arranged
Enterprising Towns competition	Chamber	03/10/2017
Brexit – Implications for Local Irish	TBC	17/10/2017
businesses		

Bookings and further information can be found on www.b4b.ie

Food Enterprise

Enterprise Ireland approved a grant of €11,250 to research the viability of creating a food enterprise hub in Ballymun. This grant is based on a total spend of €22,500 which the Area Office is co-funding. We are now in the process of tendering for a consultant to carry out the research.

Vacant Neighbourhood Commercial Units

We are awaiting quotes from suppliers in respect of remedial work on the vacant unit in Sillogue. We are considering carrying out this work to make it a more attractive proposition for potential tenants.

The current status of vacant units is:

Location	Ownership	Status	Comments
Coultry Unit B	DCC	T&C's offered for a new café	MUD issues very close to being resolved. DCC waiting on solicitors from both sides. Tenant still very eager to progress with café
Coultry Unit C & D	DCC	Vacant	A number of viewings have taken place on Unit D with limited follow-up
Sillogue, Unit 3	DCC	Vacant	See above
Shangan Unit 3	DCC	Vacant	Available, To be advertised shortly
Shangan, Unit 4	DCC	Vacant	Available, To be advertised shortly
Turnpike, Unit 1 & 2	DCC	Vacant	2 Expressions of interest received, one with significant potential

<u>Free Wi-Fi for Plaza</u> – The Wi-Fi installation has been completed and is now fully functional. The Economic Development Officer has been in touch with DCU who are open to the prospect of their 'Next Generation Management' students taking it on as a project to develop a strategy around maximising its potential. A meeting will take place over the next week.

Civic Alliance Update

The next Civic Alliance Meeting was held on 14th September 2017, where there was a presentation on the North City Operations Depot and an update on the LAP.

The Economic Sub Committee met on 31st August. Liam Barry, Economic Development Officer gave an update on the feasibility application which was submitted to the Regional Development Fund to research food enterprise space in Ballymun as mentioned above. There was an update on the B4B network, highlighting recent events. Ballymun have put forward a bid for the Enterprising Towns Competition and the judges will be visiting Ballymun in October. There will be a presentation on how enterprise and community work together. There will be another start up event in November; it will be about growing business internationally via ecommerce. Mark Kellett will invite a PR expert to the next sub committee meeting to give guidance on developing a communication strategy.

<u>The Social Sub Committee Meeting</u> which was due to be held on 11th September was cancelled. A sub-committee is looking at Welfare Dependency in Ballymun.

<u>The Physical Sub Committee</u> held a meeting on 7th September. There was an update on the LAP, the Northern Site, Civic Office new lettings and detenanting of the shopping centre.

A package of projects in Sillogue has been approved to proceed to preliminary design stage.

Sillogue Avenue – Main Street Link Road, Gateway Crescent Extension, Sillogue Avenue Realignment (continuation of the Sillogue Avenue – Main Street Link Road). Sillogue Gardens upgrade.

The roads projects all have Part 8 approval. They require detailed design, preparation of tender documents, procurement of a contractor, contract administration and site supervision, and finally handover.

Sillogue Gardens, along with a number of other areas of older housing in Ballymun, has significant issues with existing infrastructure. The existing drainage infrastructure is in very poor condition with significant damage, blockages and other shortcomings related to the original drainage installation. There are also significant issues with the existing road and footpath construction and condition. The public lighting is also substandard. In order to address these issues major remedial works are required. These works require surveys of existing roads and drainage systems, provision of a number of costed options, detailed design of chosen option, preparation of tender documents, procurement of a contractor, contract administration and site supervision, and finally, handover.

Draft Ballymun Local Area Plan Update

At a Special Council Meeting on the 11th July 2017, the Elected Members considered the Draft Ballymun Local Area Plan, and the Chief Executive's Report No. 199/2017 on the Public Submissions, and Report No. 254/2017 on Motions from the Elected Members, resolved to amend the Draft Ballymun Local Area Plan, and to place the material amendments on public display. The public display period of the Proposed Material Alterations of the Draft Ballymun LAP took place from Monday 31st July to Monday 28th August 2017 (inclusive). A total of 24 no. submissions/observations were received during this statutory display period. The Chief Executive's report on these submissions (report No. 310/2017) was circulated to the Elected Members on Tuesday 5th September, and a briefing session with the Members was organised for Friday 8th September. The Elected Members have until close of business on Friday 15th September to submit motions on the Chief Executive's report. This will be followed by a report on any such motions. The Chief Executives Report on the motions received and the Draft Planning Scheme will be considered at the meeting of the City Council on Monday 2nd October at 6.15pm, where the Council will decide by resolution to make or not to make the Local Area Plan. A LAP shall have effect four weeks from the day that it is made.

Shopping Centre

The Credit Union are currently fitting out their new unit in the Civic Centre.

Northern Site:

Lidl is due to lodge the planning application by the end of September. It is Lidl's intention to display the plans to the public in the Ballymun Civic Centre atrium on the 19th September

from 4pm to 8pm. The North West Area Elected Members have been invited to attend a preview of the plans and do a walk around with the design team at 1.30pm on the same date before the main public exhibition.

Small Housing Site at Balbutcher Lane

Quotes were recently obtained from sales agents for the proposed marketing and disposal of this site. We hope to be able to put the site on the market in the near future.

Safety Fora Updates

Safer Ballymun

A meeting of this forum took place on Tuesday September 12th at 7pm in the Council Chamber, Ballymun Civic Centre. It was well attended by local residents, DCC staff and public representatives.

Councillor Noeleen Reilly gave an update on the recent City Neighbourhood Awards held in Ballymun Civic Centre and thanked everybody involved for their efforts. The Gardaí gave the crime statistics for the period since the last meeting. Issues that were discussed following this included the recent shootings, anti-social behaviour in particular drug dealing in the Courts, and illegal dumping. Residents also expressed concern about Halloween approaching and what plans are being put in place for this. Safety Week will take place from Monday 23rd of October to Friday 27th October and various events are being planned during this week.

The next meeting is scheduled to take place on Tuesday, October 24th and this meeting will be the launch of Safer Ballymun Safety Week.

Drumcondra Glasnevin Community Forum

The next meeting of this forum is scheduled to take place on Wednesday September 27th.

Mary Taylor
Assistant Area Manager



The Chairman and Members of North West Area Committee.

Development Department Civic Offices

Meeting: 19th September 2017

Item No 19

With reference to the proposed disposal and acquisition of lands at Balbutcher Lane, Ballymun, Dublin 11.

To facilitate the road realignment at Balbutcher Lane under Part 8 of the Planning and Development Act an agreement has been reached between Dublin City Council and Mr. Edward O'Dwyer of St. Margaret's Property Limited for an exchange of land subject to the following terms and conditions:

- That Dublin City Council shall dispose of its fee simple interest in Plot A which is shown coloured blue on attached Map Index Number SM-2017-0041-001 for no consideration.
- 2. That Dublin City Council shall acquire the fee simple interest in Plot B which is shown coloured pink on attached Map Index Number **SM-2017-0041-001**, for no consideration.
- 3. That this transaction is subject to satisfactory proof of title by the applicant and Dublin City Council.
- 4. That prior to the completion of this transaction, the applicant shall complete all snagging works to the existing part of Hampton Wood Drive (shown coloured yellow on Map Index Number **SM-2017-0041-001**), to the written satisfaction of Dublin City Council's Roads and Drainage Services Departments.
- That Dublin City Council shall complete the surface course to the existing part of Hampton Wood Drive - shown coloured yellow on Map Index Number SM-2017-0041-001
- 6. That in order to facilitate the completion of Hampton Wood Drive and the construction of a new junction at Balbutcher Lane/Hampton Wood Drive ("the road construction works"), the applicant shall permit Dublin City Council and its nominees access to the areas shown hatched in green on Map Index Number SM-2017-0041-003 for the purposes of carrying out site investigation works.
- 7. That in order to facilitate the road construction works, the applicant shall permit Dublin City Council and its nominees access to the areas shown hatched orange on Map Index Number SM-2017-0041-002 for the purposes of completing site surveys and road construction works. The final boundary of the working areas shall be confirmed and agreed between the parties prior to the commencement of construction works.

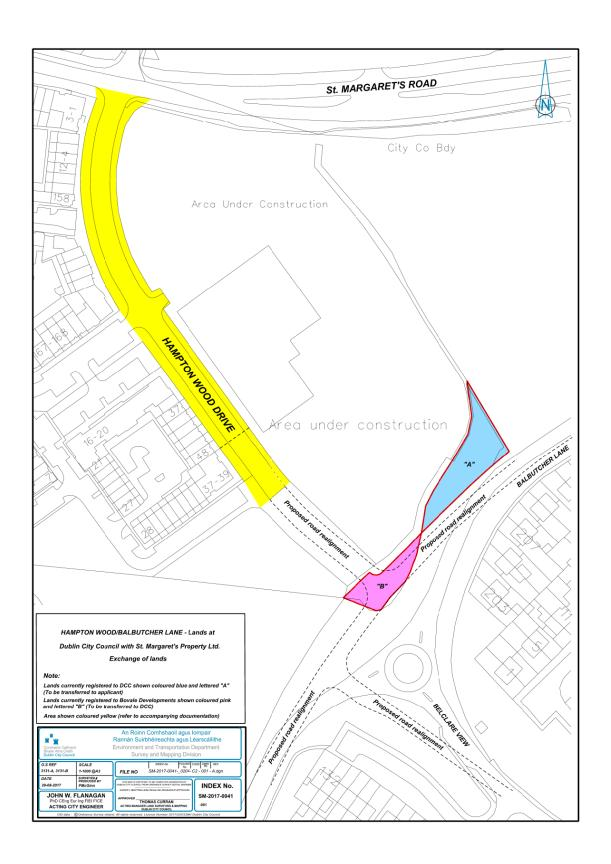
- 8. That prior to the commencement of the road construction works, the applicant and Dublin City Council shall engage with a view to agreeing a road construction timeline and approximate construction period. Dublin City Council and its nominees shall complete all road construction works in an efficient and reasonable timeframe once entry is made on the applicant's land.
- 9. That all outstanding charges, rates and taxes (if any) on the plots shall be cleared prior to the completion of the transaction.
- 10. That each party shall be responsible for their own costs (including any VAT and stamp duty liability) in this matter.
- 11. That this proposal is subject to the necessary approvals and consents being obtained.
- 12. That no agreement enforceable at law is created or intended to be created until exchange of contracts has taken place.

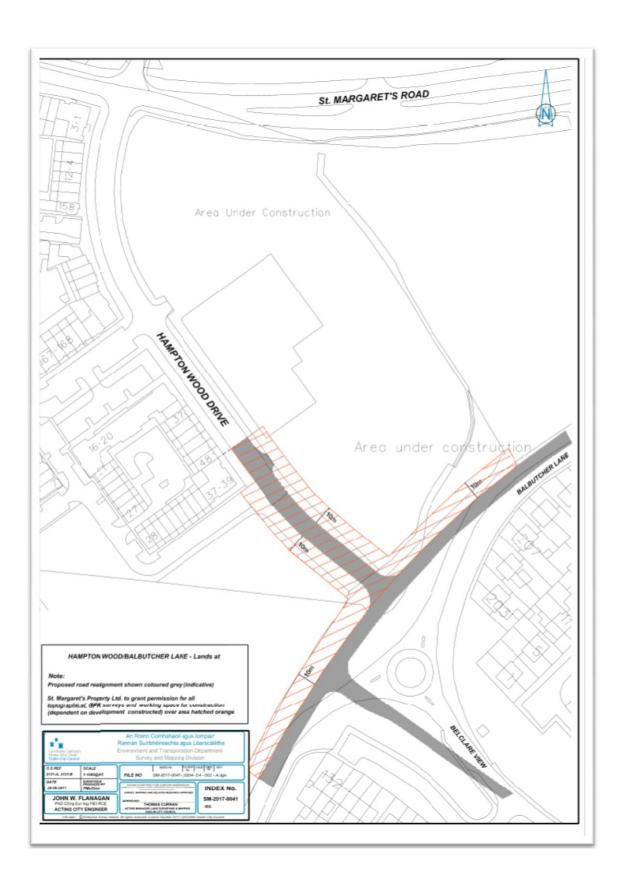
The dates for the performance of any of the requirements of the proposed agreement may be amended at the absolute discretion of the Executive Manager.

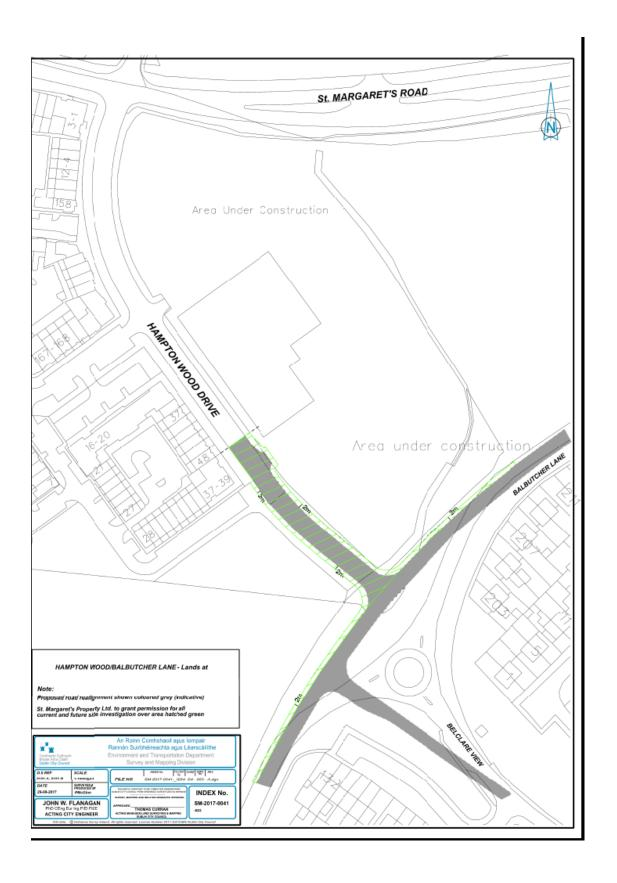
No agreement enforceable at law is created or is intended to be created until exchange of contracts has taken place.

The disposal shall be subject to any such covenants and conditions as the Law Agent in his discretion shall stipulate.

Paul Clegg
Executive Manager









The Chairman and Members of North West Area Committee

Planning & Property Development Department Civic Offices

Meeting: 19th September 2017

Item No: 20

With reference to the proposed grant of lease of Workshop 1, Poppintree Neighbourhood Centre, Ballymun, Dublin 11

Quinns Convenience Store Limited currently holds leases in a number of retail Units at Poppintree Neighbourhood Centre and has also been granted successive licence agreements for storage purposes in Workshop 1 Poppintree Neighbourhood Centre. The last of these licence agreements terminated on the 31st November 2015.

The Chief Valuer has now agreed terms in relation to the granting of a lease in workshop 1 Poppintree Neighbourhood Centre, which is shown outlined red and coloured pink on Map Index No.**SM-2016-0056**, with a right of way shown coloured yellow, a copy of which is submitted with this report.

It is therefore proposed to grant a lease of Workshop 1 Poppintree Neighbourhood Centre, Ballymun, Dublin 11, to Quinns Convenience Store Limited subject to the following terms and conditions:

- 1. That the lease shall be for a term of five years from the 1 December 2015.
- 2. That the rent shall be €5,880 (five thousand eight hundred and eighty euro) per annum, payable quarterly in advance by standing order or electronic funds transfer.
- 3. That the subject property shall be used solely for storage purposes, during the hours of 8.30 am to 10 pm daily.
- 4. That the tenant shall be responsible for all outgoings associated with its use of the subject property including, inter alia, service charges, taxes, rates, utilities and waste disposal.
- 5. That the tenant shall be responsible for internally repairing and insuring the subject property.
- 6. That the tenant shall be responsible for fully insuring the property and shall indemnify Dublin City Council against any and all claims arising from its use of the property. Public Liability Insurance (minimum of €6.5 million) and Employers Liability Insurance (minimum of €13 million) shall be required.

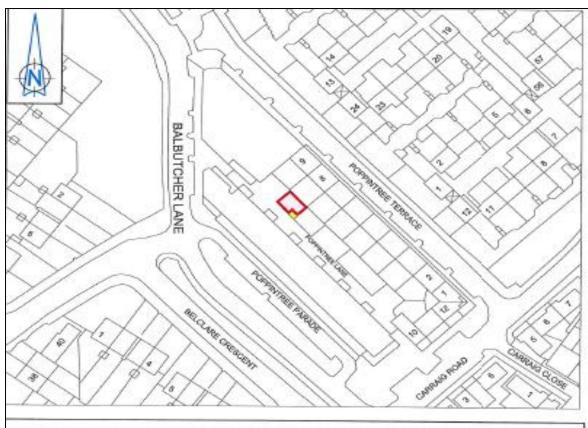
- 7. That the tenant shall not assign or sublet without the prior written consent of the Landlord.
- 8. That the tenant shall not carry out any structural alterations or erect any external signage without the prior written consent from the Landlord.
- 9. That the tenant shall leave the building clean and tidy upon termination of this lease.
- 10. That the applicant shall ensure that the rear access gate, without hindrance to the business activities of other tenants in Poppintree Lane, is secured and locked by 7pm seven days a week.
- 11. That the lease will be subject to any other terms and conditions as deemed appropriate by the Council's Law Agent.
- 12. That the applicant shall sign a Renunciation of Rights to a New Tenancy.
- 13. That the applicant shall be responsible for the payment of any Stamp Duty and VAT liability that may arise on the creation of this lease.
- 14. That each party shall be responsible for their own fees and costs incurred in this matter.

The disposal shall be subject to any such covenants and conditions as the Law Agent in his discretion shall stipulate.

The dates for the performance of any of the requirements of the proposed agreement may be amended at the absolute discretion of the Executive Manager.

No agreement enforceable at law is created or intended to be created until an exchange of contracts has taken place.

Paul Clegg Executive Manager



POPPINTREE NEIGHBOURHOOD CENTRE Workshop 1

Note: Right of Way over area coloured yellow



An Roinn Comhshaoil agus Iompair Rannán Suirbhéireachta agus Léarscáilithe Environment and Transportation Department

Survey and Mapping Division

O.S REF SCALE
3131-09 1:1000

DATE SURVEYED / PRODUCED BY A. Acinelli - T. Curran

JOHN W. FLANAGAN

PhD CEng Eur Ing FIEI FICE ACTING CITY ENGINEER FILE NO SM-2016-0056-_0204- G3 - 001 - A.dgn

THE MAP AS CHITTENED TO BE COMPUTED RESIDENCY POLICY CONTROL FOR MAP AS CHITTENED TO BE COMPUTED RESIDENCY PARTY DISTRICT MAP AS CHITTENED TO BE COMPUTED RESIDENCY APPROVED BY CONTROL FOR MAP AS CHITTENED RESERVED APPROVED HER STATEMENT APPROVED AND ASSESSMENT APPROVED ASSESSMENT APP

APPROVED THOMAS CURRAN
ACTING MANAGER LAND SURVEYING & MAPPING
BUBLIN CITY COUNCE.

SM-2016-0056

OSI date : © Crahance Survey Instand. All rights reserved. License Number 2015 (22/CCMM/ Dublin Cty Council